# MINUTES OF MEETING OF BOARD OF DIRECTORS NOVEMBER 18, 2021

THE STATE OF TEXAS	§
COUNTY OF HARRIS	§
HARRIS COUNTY MUNICIPAL UTILITY DISTRICT NO. 132	§

The Board of Directors (the "*Board*") of Harris County Municipal Utility District No. 132 (the "*District*") met in regular session, open to the public, at the office of Norton Rose Fulbright US LLP, 1301 McKinney, Suite 5100, Houston, Texas 77010, and via teleconference, on November 18, 2021 at 3:00 p.m.; whereupon the roll was called of the Board, to-wit:

Tim Stine, President
Don House, Vice President
Gregg Mielke, Secretary
Michael Whitaker, Assistant Secretary
Darrell Jamison, Assistant Secretary

All members of the Board were present. Also attending all or parts of the meeting were Mr. Nick Bailey of BGE, Inc. ("BGE"), engineers for the District; Ms. Lina Loaiza of Bob Leared Interests, Tax Assessor and Collector for the District; Ms. Karrie Kay of Myrtle Cruz, Inc. ("MCI"), bookkeepers for the District; Mr. Allen Jenkins of Inframark ("Inframark"), operator of the District's facilities; and Ms. Kathleen Ellison and Ms. Jane Maher of Norton Rose Fulbright US LLP ("NRF"), attorneys for the District.

**Call to Order.** The President called the meeting to order in accordance with notice posted pursuant to law, copies of certificates of posting of which are attached hereto as *Exhibit "A"*, and the following business was transacted:

- 1. Board finding of existence of emergency or public necessity making the convening at one location of a quorum of the governmental body difficult or impossible and permitting a meeting by telephone pursuant Section 551.125 of the Texas Open Meetings Act. Upon motion by Director House, seconded by Director Mielke, after full discussion and the question being put to the Board, the Board voted unanimously to find the existence of an emergency or public necessity making the convening at one location of a quorum of the governmental body difficult or impossible and permitting a meeting by telephone pursuant to Section 551.125 of the Texas Open Meetings Act due to COVID-19.
  - 2. **Public Comments**. There were no comments.
- 3. **Minutes.** Proposed minutes of the regular meeting of October 21, 2021, previously distributed to the Board, were presented for approval. Upon motion by Director House, seconded by Director Whitaker, after full discussion and the question being put to the Board, the Board voted unanimously to approve the minutes of the meeting of October 21, 2021, as presented.
- 4. **Appoint and Qualify Director.** Ms. Ellison stated that Mr. Jamison has completed the Statement of Officer, Oath of Office and Affidavit of Director and is qualified to serve as a director. Upon motion by Director House, seconded by Director Mielke, after full discussion and the question being put to the Board, the Board voted unanimously to appoint Mr. Jamison as a Director.

- 5. **Election of Officers.** The Board discussed the current positions. Upon motion by Director Whitaker, seconded by Director House, after full discussion and the question being put to the Board, the Board voted unanimously to keep the same slate of officers and appoint Director Jamison as Assistant Secretary.
- 6. Review Tax Assessor and Collector's Report and authorize payment of certain bills. The President recognized Ms. Loaiza, who reviewed with the Board the Tax Assessor and Collector's Report, a copy of which is attached hereto as *Exhibit B*. She reported that 99.49% of the District's 2019 taxes and 99.39% of the District's 2020 taxes had been collected as of October 31, 2021.

Upon motion by Director House, seconded by Director Mielke, after full discussion and the question being put to the Board, the Board voted unanimously to approve the Tax Assessor and Collector's Report and to authorize payment of check numbers 1704 through 1707 from the Tax Account to the persons, in the amounts, and for the purposes stated in the report.

7. **Review Bookkeeper's Report, authorize payment of bills and approve Investment Report.** The President recognized Ms. Kay, who reviewed the Bookkeeper's Report, the Investment Report, and the Deposit Collateral Report, copies of which are attached hereto as *Exhibit C.* 

Upon motion by Director House, seconded by Director Whitaker, after full discussion and the question being put to the Board, the Board voted unanimously to accept the Bookkeeper's Report and to authorize payment of check numbers 1001 through 1028 from the Operating Account to the persons, in the amounts, and for the purposes stated therein.

- 8. Review Operations Report and authorize District maintenance and termination of delinquent account. The President recognized Mr. Jenkins, who reviewed the Operations Report for October 2021, a copy of which is attached as *Exhibit D*. He reported a 92.2% accountability for the period September 30, 2021 through October 27, 2021.
- Mr. Jenkins reviewed the Executive Summary and the Major Maintenance Summary for October 2021.
- Mr. Jenkins reviewed delinquencies. He reported that 85 letters were mailed, 33 delinquent tags were hung, and six accounts were disconnected for non-payment.

The Board reviewed the letter to KRP, LP Walters Wedding Estates, Lifetime Fitness and Atascocita Golf Course regarding the sinkhole on their shared sanitary sewer line (the "Letter"), a copy of which is attached hereto as *Exhibit E*. Upon motion by Director Mielke, seconded by Director House, after full discussion and the question being put to the Board, the Board voted unanimously to approve the Letter.

Mr. Jenkins reported that due to the expansion of FM 1960, there is little room between FM 1960 and Lift Station No. 1. He noted that Inframark does not have a place to set up anymore and will need to shut down a lane on FM 1960 when maintaining the lift station. He said it was a safety issue. Discussion ensued. Mr. Bailey stated that he would coordinate with Inframark to look at the options for access to the site and report back to the Board.

Upon motion by Director Mielke, seconded by Director House, after full discussion and the question being put to the Board, the Board voted unanimously to approve the Operations Report

and to approve termination of the delinquent accounts in accordance with the terms of the District's Rate Order.

- 9. Review Engineer's Report, authorize necessary capital projects and authorize capacity commitments. The President recognized Mr. Bailey, who presented to and reviewed with the Board the Engineer's Report, a copy of which is attached hereto as *Exhibit F*.
- Mr. Bailey updated the Board on the District's annual tank evaluations. He stated that additional tank inspections are scheduled for the summer months in 2022.
- Mr. Bailey reported on the Waterline Replacement, Phase 2. He stated that the contractor, Android Construction Services, LLC, continues the waterline installation on the project. He presented Pay Estimate No. 7 in the amount of \$74,898.46 for the Board's approval. He also presented Change Order No. 3 in the amount of \$20,355.65 for the cost increases for the remaining six-inch PVC pipe and additional project materials. Discussion ensued. The Board requested that the contractor provide an updated schedule. Ms. Ellison stated that she will review the contract regarding the justification for Change Order No. 3. It was the consensus of the Board to approve the pay estimate but not to take action on the change order at this time.
- Mr. Bailey reported on the Waterline Replacement, Phase 3 and stated that BGE received final approval from Harris County on the construction plans and that BGE is waiting for final approval from the City of Houston.
- Mr. Bailey stated that the contractor for the Rehabilitation of Lift Station Nos. 2 and 3, T. Gray Utility & Rehab, has completed the work at Lift Station No. 3 and is waiting on the material to arrive to proceed with Lift Station No. 2.
- Mr. Bailey reported on the rehabilitation of the Water Plant facilities and stated that the contractor, D&M Tank, LLC, has begun work on the project. He presented Pay Estimate No. 1 in the amount of \$45,135.00 for the Board's approval.
- Mr. Bailey discussed the drainage on Kings River Road. He stated that BGE continues with the design on lowering of the roadside ditch on the south side of Kings River Road, which will help facilitate drainage in the areas behind the houses on the east side of Kings Crown Ct. He noted that the construction plans will need to be approved and permitted through Harris County, as the proposed work will be located within the county road right-of-way.
- Mr. Bailey discussed the Point Holes 8 and 9 Drainage Improvements. He stated that the project involves construction of swales across Point Holes 8 and 9, which will help take flow out of the Sunny Shores drainage system. He noted that BGE has continued discussions with the golf course staff regarding the provisions in the Access Easement and Construction Agreement and advised the golf course that the District will reimburse the golf course for one half the cost to purchase the sod up to \$10,500. He noted that the golf course has provided three proposed haul locations for the fill, which are shown on an exhibit provided to the Board, and that the golf course has approved the Access Easement and Construction Agreement. He requested the Board's authorization to advertise for bids. Director House left at this time.
- Mr. Bailey reported on the Drainage Channel Outfall to Atascocita Shores and stated that BGE remains concerned about the area of the drainage channel between the bulkhead/weir and the outfall at Atascocita Shores Drive, especially in light of the recent fill that has been placed on the adjacent parcel to the south. He noted that there are a number of areas where a significant

amount of dirt and silt have built up, which impedes the drainage capabilities of the channel and reduces the amount of storage capacity in the channel during large rainfall events. He noted that he would continue to search for partnership programs with the Harris County precinct, which might provide partial funding for this type of drainage improvement project.

- Mr. Bailey discussed the American Water Infrastructure Act ("AWIA"). He reviewed the Emergency Response Plan ("ERP"). Discussion ensued. He noted that the deadline to certify the ERP with the Environmental Protection Agency is December 31, 2021. If was the consensus of the Board to defer the approval of certification until the next meeting.
- Mr. Bailey reported that the Atascocita Joint Operations Board ("AJOB") met on Tuesday, November 16, and stated that AJOB will soon be bidding the WWTP rehabilitation work.

Upon motion by Director Whitaker, seconded by Director Mielke, after full discussion and the question being put to the Board, the Board voted unanimously to: (1) approve the Engineer's Report; (2) approve Pay Estimate No. 7 to Android Construction Services, LLC in the amount of \$74,898.46 for the Waterline Replacement, Phase 2; (3) approve Pay Estimate No. 1 to D&M Tank, LLC in the amount of \$45,135.00 for the Water Plant 1 and 2 Rehabilitation; (4) authorize BGE to advertise for bids for the swale work for the Point Holes 8 and 9 Drainage Improvements; and (5) approve the Access Easement and Construction Agreement, subject to Ms. Ellison's final review.

- 10. Authorize certification to EPA of completion of Emergency Response Plan. This item was addressed under the previous item.
- 11. Consider FM 1960 Widening issues, including hook up of new meters. Mr. Bailey reported that the contractor for the Texas Department of Transportation ("TxDOT") is substantially done with the relocation of the water lines and that the relocation of the force main is ongoing. He noted that he will resubmit the reimbursement request to TxDOT for the easement acquisitions when all easement owners have cashed their agreed upon payments from the District.
- 12. Discuss and take action in connection with District communications and website. There was no report.
- 13. **Matters pertaining to 2022 Director Election, including Appointment of Agent and consideration of joint election with Harris County.** Ms. Ellison discussed the 2022 Directors Election. She presented the Appointment of Agent for the 2022 Directors Election, a copy of which is attached hereto as *Exhibit G*. She also presented the Notice of Deadline to File Applications for Place on the Ballot, a copy of which is attached hereto as *Exhibit H*. Upon motion by Director Mielke, seconded by Director Whitaker, after full discussion and the question being put to the Board, the Board voted unanimously to appoint Jane Maher as the Election Agent for the upcoming Directors Election scheduled for May 7, 2022.

Ms. Ellison informed the Board that Harris County is offering joint election services for the May 7, 2022 election. Discussion ensued. The Board agreed to move forward with its own election, rather than a joint election with Harris County, if an election is needed.

14. **Other director and consultant reports.** Ms. Ellison informed the Board that a claim has been filed with Inframark for a sewer back-up at the residential property located at 7827 Lake Mist Court. She said she forwarded it to the District's insurance carrier. Discussion ensued.

Ms. Kay stated that she will hold check no. 1016 to McDonald & Wessendorff Insurance until the Board discusses the insurance renewal at the December meeting.

15. **Discuss meeting location and time and take appropriate action.** Discussion ensued regarding the location and time of the December Board meeting. It was the consensus of the Board to hold the next meeting on December 16, 2021, at 3:00 p.m. at the NRF office and by teleconference.

THERE BEING NO FURTHER BUSINESS TO COME BEFORE THE BOARD, the meeting was adjourned.

\* \* \*

The above and foregoing minutes were passed and approved by the Board of Directors on December 16, 2021.

President, Board of Directors

ATTEST:

Secretary, Board of Directors

(DISTRICT SEAL)



# HARRIS COUNTY MUNICIPAL UTILITY DISTRICT NO. 132 NOTICE

In accordance with Chapter 551, Texas Government Code, take notice that the Board of Directors of Harris County Municipal Utility District No. 132 will meet in regular session, open to the public, at Norton Rose Fulbright US LLP, 1301 McKinney, Suite 5100, Houston, Texas 77010, and by teleconference at 3:00 p.m. on **Thursday, November 18, 2021**. Directors, consultants, and the general public may participate in the meeting by attending the meeting at the location listed or dialing the following number: **1-346-248-7799, Meeting ID: 994 2518 9972**. Meeting documents can be found at <a href="https://www.hcmud132.com/">https://www.hcmud132.com/</a>.

**VIDEOCONFERENCE MEETING.** You can join by computer or any smart device with the Zoom app. Join Zoom Meeting:

https://nortonrosefulbright.zoom.us/j/99425189972

At such meeting, the Board will consider and act on the following matters:

- 1. Board finding of existence of emergency or public necessity making the convening at one location of a quorum of the governmental body difficult or impossible and permitting a meeting by telephone pursuant to Section 551.125 of the Texas Open Meetings Act;
- 2. Receive comments from the public (3 minutes maximum per person);
- 3. Approve minutes of meeting of October 21, 2021;
- 4. Appoint and Qualify Director;
- 5. Election of officers;
- 6. Approve Tax Assessor and Collector's Report and authorize payment of bills;
- 7. Approve Bookkeeper's Report, authorize payment of bills, review investment report and any necessary changes;
- 8. Approve Operations Report and authorize District maintenance and termination of delinquent accounts:
- 9. Approve Engineer's Report, authorize necessary capital projects, and authorize capacity commitments;
- 10. Authorize certification to EPA of completion of Emergency Response Plan;
- 11. Consider FM 1960 Widening issues, including hook up of new meters;
- 12. Discuss and take action in connection with District communications and website;
- 13. Matters pertaining to 2022 Directors Election, including Appointment of Agent and consideration of joint election with Harris County;
- 14. Other director and consultant reports;
- 15. Discuss meeting location and time and take appropriate action, and such other matters as may properly come before it.

If, during the course of the meeting covered by this Notice, the Board should determine that a closed or executive session of the Board should be held or is required in relation to any agenda item included in this Notice, then such closed or executive meeting or session, as authorized by the Texas Open Meetings Act, will be held by the Board at the date, hour, and place given in this Notice concerning any and all subjects for any and all purposes permitted by Sections 551.071-551.084 of the Texas Government Code and the Texas Open Meetings Act, including, but not limited to, Section 551.071 - for the purpose of a private consultation with the Board's attorney on any or all subjects or matters authorized by law.

Persons with disabilities who plan to attend this meeting and would like to request auxiliary aids or services are requested to contact the District's paralegal at (713) 651-5589 at least three business days prior to the meeting so that appropriate arrangements can be made.

#### Maher, Jane

From: The Texas Network <support@texasnetwork.com>

Sent: Friday, November 12, 2021 11:51 PM

To: Maher, Jane; Russell Lambert

**Subject:** RE: HCMUD No. 132 November Posting

Posted

https://www.hcmud132.com/meetings/index.html

--

Thank you!

The Texas Network support@texasnetwork.com https://texasnetwork.com

From: Maher, Jane <jane.maher@nortonrosefulbright.com>

**Sent:** Friday, November 12, 2021 11:32 AM **To:** Russell Lambert <russ@texasnetwork.com>

Cc: The Texas Network <support@texasnetwork.com>

Subject: HCMUD No. 132 November Posting

Hi Russ,

Please post the attached agenda to the website and return the COP at your earliest convenience.

Thanks,

Jane Maher | Senior Paralegal Norton Rose Fulbright US LLP 1301 McKinney, Suite 5100, Houston, Texas 77010-3095, United States Tel +1 713 651 5589 | Fax +1 713 651 5246 jane.maher@nortonrosefulbright.com

#### NORTON ROSE FULBRIGHT

Law around the world nortonrosefulbright.com

**CONFIDENTIALITY NOTICE:** This email, including any attachments, is confidential and may be privileged. If you are not the intended recipient please notify the sender immediately, and please delete it; you should not copy it or use it for any purpose or disclose its contents to any other person. Norton Rose Fulbright entities reserve the right to monitor all email communications through their networks.

Norton Rose Fulbright Australia, Norton Rose Fulbright LLP, Norton Rose Fulbright Canada LLP, Norton Rose Fulbright South Africa Inc and Norton Rose Fulbright US LLP are separate legal entities and all of them are members of Norton Rose Fulbright Verein, a Swiss verein. Norton Rose Fulbright Verein helps coordinate the activities of the members but does not itself provide legal services to clients. Details of each entity, with certain regulatory information, are available at nortonrosefulbright.com.

# HARRIS COUNTY M.U.D. #132 TAX ASSESSOR/COLLECTOR'S REPORT

10/31/2021

Taxes Receivable: 8/31/2021 \$ 54,782.03 Reserve for Uncollectables ( 33,277.30) Adjustments (<u>367.90</u>) \$ 21,136.83 Original 2021 Tax Levy \$ 479,780.16 56,070.28 <u>535,8</u>50.44 Adjustments 556,987.27 Total Taxes Receivable \$ Prior Years Taxes Collected \$ 2,272.58 2021 Taxes Collected ( .0%) 207.53 2,480.11 Taxes Receivable at: 10/31/2021 554,507.16 2021 Receivables:

bob leared interests

535,642.91

11111 Katy Freeway, Suite 725 Houston, Texas 77079-2197

Debt Service

Maintenance

Phone: (713) 932-9011 Fax: (713) 932-1150

		Month of 10/2021	Fiscal to Date 6/01/2021 - 10/31/2021
Beginning Cash Balance	\$	42,417.82	66,315.73
Receipts:			
Current & Prior Years Taxes Penalty & Interest Additional Collection Penalty Stale Dated Checks		691.06 118.44 136.73	419.06 878.43 858.74 825.00
Overpayments Funds Pending Certification Refund - due to adjustments Rendition Penalty		12.81 4.49- 57.67 23.81	177.51 4.49- 4,922.17 33.78
TOTAL RECEIPTS	\$	1,036.03	8,110.20
Disbursements:			
Atty's Fees, Delq. collection CAD Quarterly Assessment Publications, Legal Notice Refund - due to adjustments Transfer to General Fund Tax Assessor/Collector Fee Bank Charge Rendition Penalty CAD Portion Postage Records Maintenance Copies Envelopes - May Del Stmts Check Cost Delinquent Report Assistance Positive Pay		270.81 850.90 2,870.07 2,245.45 47.74 192.95 30.00 77.18 100.80 25.00	514.02 2,071.00 850.90 6,030.05 15,000.00 11,227.25 251.18 7.24 1,037.42 60.00 201.52 51.60 100.80 155.00
TOTAL DISBURSEMENTS	(\$	6,710.90)	( 37,682.98)
CASH BALANCE AT: 10/31/2021	\$_	36,742.95	36,742.95

Disbursements for month of November, 2021

Check@	Payee	Description	Amount
1704	W/T to General Fund 11/17/21 PBFCM	Transfer to General Fund Atty's Fees, Delq. collection	\$ 15,000.00 451.20
1705 1706 1707	Curie James M & Deborah Dry Clean Planet Bob Leared	Refund - due to adjustments Refund - due to overpayments Tax Assessor/Collector Fee	55.47 12.81 2,627.00
TOTAL DIS	BURSEMENTS		\$ 18,146.48
Remaining	Cash Balance		\$ 18,596.47

Wells Fargo Bank, N.A.

# HISTORICAL COLLECTIONS DATA

Year	Collections Month Of 10/2021	Adjustments To Collections 10/2021	Total Tax Collections at 10/31/2021	Total Taxes Receivable at 10/31/2021	Collection Percentage
2021 2020 2019 2018 2017 2016 2015 2014 2013 2012 2010 2009 2008 2007 2000 2009 2008 2000 2000 2000 2000 2000	207.53 541.20	28.17-29.50-	207.53 569,305.45 559,392.30 531,274.52 566,389.66 567,732.77 577,188.43 596,268.19 592,701.33 698,937.26 987,519.33 1,454,093.59 1,522,906.66 1,474,164.14 1,439,191.03 1,280,418.91 1,774,756.21 2,007,456.15 1,898,821.26 1,765,848.46 1,702,889.94 1,606,559.30 1,508,261.67 1,418,809.31 1,439,047.38 1,404,559.60 1,351,231.35 1,272,691.77 1,190,627.58 1,118,809.31 1,064,724.10 1,010,235.99 1,038,281.57 1,084,794.90 1,157,367.54 1,158,289.16 970,629.19	535,642.91 3,506.71 2,873.58 1,211.55 850.63 635.05 491.64 337.11 328.88 281.88 566.48 862.60 812.42 794.53 619.95 618.59 688.28 164.64 786.24 170.52 176.40 191.10 199.19 202.86 211.83 219.32 223.73 214.91 212.39 211.68 199.63	.039 99.388 99.489 99.772 99.850 99.888 99.915 99.943 99.945 99.947 99.946 99.957 99.952 99.961 99.959 99.990 99.988 99.987 99.988 99.987 99.988 99.988 99.988 99.988 99.988 99.988 99.988 99.988 99.988 99.988
	(Percentage o	of collections same	period last year	.233	)

# HISTORICAL TAX DATA

Year	Taxable Value	SR/CR	Tax Rate	Adjustments	Reserve for Uncollectibles	Adjusted Levy
2021	645,602,954	02/02	.083000	56,070.28		535,850.44
2020	650,935,129	14 / 14	.088000	80,489.15	10.62	572,812.16
2019	624,740,036	26 / 26	.090000	71,476.63		562,265.88
2018	591,654,616	35 / 35	.090000	36,116.41	3.24	532,486.07
2017	601,656,888	36 / 36	.094300	21,464.44	122.08	567,240.29
2016	591,750,572	49 / 49	.096100	23,871.57	304.60	568,367.82
2015	564,467,611	45 / 45	.102400	50,466.59	334.65	577,680.07
2014	523,571,842	51 / 51	.114000	68,403.31	266.62	596,605.30
2013	474,682,503	63 / 63	.125000	44,328.86	324.17	593,030.14
2012	451,286,318	56 / 56	.155000	40,300.52	274.77	699,219.14
2011	449,659,888	78 / 78	.220000	131,465.45	1,166.21	988,085.81
2010	434,510,941	01/56	.335000	114,475.12	655.83	1,454,956.19
2009	454,980,097	01/51	.335000	132,656.05	464.49	1,523,719.08
2008	440,463,925	02/67	.335000	165,583.65	595.67	1,474,958.67
2007	411,626,399	01/10	.350000	137,381.75	882.02	1,439,810.98
2006	366,374,335	01/82	.350000	186,042.05	1,273.32	1,281,037.50
2005	386,345,294	01 / 73	.460000	149,733.52	1,744.16	1,775,444.49
2004	358,713,310	01/39	.560000	196,911.56	1,173.77	2,007,620.79
2003	339,570,610	04/35	.560000	257,924.17	1,987.94	1,899,607.50
2002	304,739,010	07/35	.580000	238,424.45	1,467.17	1,766,018.98
2001	284,211,440	16/39	.600000	137,823.36	2,202.30	1,703,066.34
2000	247,644,090	15 / 40	.650000	137,047.67	2,936.99	1,606,750.40
1999	223,008,520	11/34	.677500	157,458.98	2,457.95	1,508,460.86
1998	206,110,430	32/32	.690000	111,247.62	3,564.55	1,418,597.54
L997	199,883,920	00/00	.720520	68,339.32	944.39	1,439,259.21
1996	188,360,160	00/00	.746000	99,171.01	387.62	1,404,778.92
L995	177,642,980	00/00	.761000	66,551.99	408.58	1,351,455.08
994	174,220,060	00/00	.731000	18,255.63	634.49	1,272,906.68
993	165,026,400	00/00	.722400	1,074.65	1,261.79	1,190,839.97
992	155,553,340	00/00	.720000	197.21	962.10	1,119,020.99
991	157,621,010	00/00	.679000	199.63	1,608.93	1,064,923.73
990	155,659,125	00/00	.650000		1,547.84	1,010,235.99
989	159,958,894	16 / 16	.650000	498.61-	952.63	1,038,281.57
1988	155,029,730	18 / 18	.700000	620.55-	306.60	1,084,280.96
L987	155,113,920	00/00	.700000	953.33-	49.21	1,084,794.90
L986	165,338,220	00/00	.700000	, , , , , ,		1,157,367.54
L985	165,469,880	00/00	.700000			1,158,289.16
L984	138,661,313	00/00	.700000			970,629.19

# TAX RATE COMPONENTS

Year	Debt Service Rate	Debt Service Levy	Maintenance Rate	Maintenance Levy
Year  2021 2020 2019 2018 2017 2016 2015 2014 2013 2012 2011 2010 2008 2007 2006 2005 2004 2003 2002 2001 2000 1999 1998 1997 1996 1999 1999 1999 1999 1999 1999				
1989 1988 1987 1986 1985 1984	.620000 .670000 .670000 .670000 .670000	990,360.93 1,037,811.82 1,038,303.74 1,107,766.12 1,108,648.25 929,030.84	.030000 .030000 .030000 .030000 .030000	47,920.64 46,469.14 46,491.16 49,601.42 49,640.91 41,598.35

#### Notes:

\$ 57.67 - REPORTED AS TAXES COLLECTED ON PREVIOUS REPORTS.
TRANSFERRED TO REFUND OF ADJUSTMENTS DUE TO CAD
C/R #14, 26.
0801-001-0010 2019 29.50 2020 25.97
0401-006-0330 2020 2.20 REFUND NOT ISSUED.

\$ 4.49 - APPLIED FUNDS PENDING CERTIFICATION. 0401-011-0100

Tax Exemptions:	2021	2020	2019
Homestead	.200	.200	.200
Over 65	40,000	40,000	40,000
Disabled	100,000	100,000	100,000

#### Last Bond Premium Paid:

Payee Date of Check Amount McDonald & Wessendorff 12/17/2020 400.00 01/24/2021 - 01/24/2022

Adjustment Summary: 2021

10/2021 / CORR 002 56,070.28

**TOTAL** 56,070.28

#### HARRIS COUNTY M.U.D. #132 Homestead Payment Plans

		Tax	Last Payment	Last Payment	Balance
Account	no.	<u>Year</u>	Amount	<u>Date</u>	<u>Due</u>
*Total	Count 0				
(I) - BLI	Contract	(A) -	- Delinguent	Attorney	Contract

# Standard Payment Plans

		Last	Last	
	Tax	Payment	Payment	Balance
Account no.	<u>Year</u>	<u>Amount</u>	<u>Date</u>	<u>Due</u>



# Myrtle Cruz, Inc.

3401 Louisiana St, STE 400 .Houston, Tx 77002-9552 . (713)759-1368 . fax 759-1264 . email first\_last@mcruz.com

HARRIS CO. MUD # 132	
Cash Report for Meeting of November 18th, 2021	
GENERAL OPERATING FUND (1620P) : BBVA BANK XXX3314 (:	
Previous cash balance, October 21st, 2021	179,175.15
plus: 1150: water & sewer revenue plus: 2161: customer meter deposits plus: 4202: inspection fees plus: 4600: tap connection fees plus: 10/11 City of Houston SPA July.	50,107.89 1,000.00 1,920.00 66,673.40 158,767.15
Total Deposits :	278,468.44
less: 10/15 dep ret	499.50 15.00 300,000.00
less checks completed at or after last meeting: 11248 WHCRWA; 9/1-9/30 billing	118,793.85 134.11
11250 Hudson Energy; 5 act 9/21-10/20	11,749.82
Beginning cash balance, November 18th, 2021	26,451.31
previous cash balance 179,175.15 10/12-11/03 8 receipts 278,468.44 other disbursements < 431,192.28 > ending cash balance	26,451.31
TIME DEPOSIT INVESTMENTS:  Independent Bank; 1/6/2021 due 1/6/2022 @ .35%  Austin Capital Bank; 1/6/2021 due 1/6/2022 @ .30%  Allegiance Bank; 1/08/21 due 1/08/22 @.25%  Wallis State Bank; 3/8/21 due 3/8/22 @ .25%  Texan Bank; 7/8/21 due 7/8/22 @ .45%  Veritex Bank; 8/20/2021 due 8/20/2022 @0.30%  Spirit of Texas; 8/22/21 due 8/22/2022 @.25%	240,000.00 240,000.00 246,066.99 240,000.00 241,564.66 244,673.62 244,587.16
DEMAND DEPOSIT INVESTMENTS:  BBVA Bank; MMS xxxxx0486	40,495.11 5,466,142.56

#### HARRIS CO. MUD # 132

Page: 2 Cash Report for Meeting of November 18th, 2021

7,203,351.49 178.61

previous investments interest ending investments 7,203,530.10

\$7,229,981.41 GENERAL OPERATING FUNDS AVAILABLE November 18th, 2021

# HARRIS CO. MUD # 132

Cash Report for Meeting of November 18th, 2021 Page: 3

# GENERAL OPERATING FUND (1620R) : CENTRAL BANK 6009166

Previous cash balance, October 21st, 2021	82,000.00
plus:       1150:       water & sewer revenue.         plus:       2161:       customer meter deposits.         plus:       4202:       inspection fees.         plus:       4300:       reg wtr auth revenue.         plus:       4330:       penalties & interest-svc accts.         plus:       10/25 HC151 LS1 Aug ck 12055.         plus:       10/25 HC151 LS1 share July ck 12054.         plus:       10/29 HC153 LS exp ck 10043.         plus:       11/18 trf frm OP PNC.	1,050.00 2,188.98 96,708.92 7,180.00 2,370.02 1,687.03 13,805.13 300,000.00
Total Deposits : Beginning cash balance, November 18th, 2021	486,307.72
Beginning cash balance, November 18th, 2021	568,307.72
less checks to be presented at this meeting: 1001 Tim Stine; 10/21,10/19 Director fees/exp	277.05
1002 Don House; 10/21 Director fees/exp	138.52
1003 Mike Whitaker; 10/21 Director fees/exp	138.53
1004 Gregg Mielke; 10/21 Director fees/exp	138.53
1005 Norton Rose Fulbright; inv 9495316552/553 Oct legal 6320 legal fees 6,540.33 6320 Txdot legal fees 650.00	7,190.33
1006 Myrtle Cruz Inc; Oct bookkeeping/exp	2,286.64
1007 Myrtle Cruz Inc; Aug-Oct bookkeeping banking changes  1008 Inframark LLC; inv 69893 Oct 2021 Operations	715.00 13,850.88
1009 Inframark LLC; inv 1134797/1134794/1134795 TXDot/billing OP. 6235	70,883.91
1010 Atascocita Joint Operations Board; Nov Sch B&C	38,532.38
1011 BGE Inc; 9211475/481/10210382/385/387/388/392/395/1407 6322 10210395 gen eng 5,648.91 6322 9211475 ls1/2reha 1,460.00 6322 9211481 wp1/2reha 2,689.17 6322 10210382FM1960WSSBS 6,000.00 6322 10210385wtrlnrpl2 8,100.00	39,162.28

# HARRIS CO. MUD # 132

Cash Report for Meeting of November 18th, 2021 Page: 4	
6322 10210387RRA/ERA 1,109.37 6322 10210388wtrlnrpl3 6,250.00 6322 10210392KingsDrng 1,467.89 6322 10211407wp1/2reha 6,436.94	
1012 Stuckey's LLC; inv 2811 r&m	700.00 41,499.00 107,419.20 52.00 75.00 5.55
2161 customer meter depos 65.00	6.25
1022 Melissa Mobley; 18610 Atasca Oaks dep ref	5.55
1023 Theresa Rowland; 18906 Atasca Oaks dep ref65.00 2161 customer meter depos 65.00 1150 less final bill 59.45-	5.55
1024 Apple Houston Restaurants; 6925 FM1960 dep ref	527.10
1025 Apple Houston Restaurants; 6925 FM1960 Irr dep ref 2161 customer meter depos 429.50 1150 less final bill 40.00-	389.50
1026 Hudson Energy; 5 acts	
previous cash balance 82,000.00 10/22-10/31 8 receipts 486,307.72 28 current checks < 446,531.21 ending cash balance	> 121,776.51
GENERAL OPERATING FUNDS AVAILABLE November 18th, 2021	\$121,776.51

Operating Budget for Fiscal Year Ending 5/31/2022 Comparison as of 11/18/2021

Recap of Revenues and Expenditures

November 18, 2021 report

October 2021

	06	CODEF 2U2 I				5 months	
	Cur	rent Period	T	Annual	Fiscal	Year-to-Date	
REVENUES	Actual	Budget	Variance	Budget	Actual	Budget	Variance
REVENUES	Actual	Budget	variance	Duuget	Actual	Budget	Variance
Operating Revenue	392,288.78	377,800	14,489	4,836,300	1,972,350.17	1,926,800	45,550
Water Revenue	57,866.34	65,000	(7,134)	700,000	267,690.55	335,000	(67,309)
Sewer Revenue	53,904.19	55,000	(1,096)	660,000	268,880.74	275,000	(6,119)
Surface Water Conversion	96,708.92	108,300	(11,591)	1,051,300	459,736.74	527,300	(67,563)
Shared LS(#1)	17,862.18	6,500	11,362	78,000	52,159.50	32,500	19,660
Penalty & Interest	7,180.00	6,000	1,180	72,000	30,563.11	30,000	563
Maintenance Taxes	0.00	0	0	510,000	15,000.00	0	15,000
Strategic Partnership Rev	158,767.15	137,000	21,767	1,765,000	878,074.63	727,000	151,075
Miscellaneous	0.00	0	0	0	244.90	0	245
Non-Operating Revenue	70,960.99	4,500	66,461	54,000	85,889.61	22,500	63,390
Taps & Inspections	70,782.38	2,500	68,282	30,000	82,343.75	12,500	69,844
Interest Income	178.61	2,000	(1,821)	24,000	3,545.86	10,000	(6,454)
Miscellaneous	0.00	. 0	ó	. 0	0.00	. 0	ó
TOTAL REVENUES	463,249.77	382,300	80,950	4,890,300	2,058,239.78	1,949,300	108,940
	Cur	rent Period	·····	Annual	Fisca	l Year-to-Date	1
EVDENDITUDES	1		Variance				1
EXPENDITURES	Actual	Budget	Variance	Budget	Actual	Budget	Variance
Operating	407,338.40	294,183	(113,155)	3,233,739	1,470,363.47	1,393,210	(77,153)
District Management	42,891.63	1,100	(41,792)	55,183	52,600.38	5,995	(46,605)
District Consultants	31,892.20	30,435	(1,457)	330,720	158,129.72	150,675	(7,455)
District Operations	332,554.57	262,648	(69,907)	2,847,836	1,259,633.37	1,236,540	(23,093)
Non-Operating	168,804.09	315,000	146,196	2,910,500	1,340,550.57	1,513,500	172,949
TOTAL EXPENDITURES	576,142.49	609,183	33,041	6,144,239	2,810,914.04	2,906,710	95,796
SURPLUS OR (DEFICIT)	(112,892.72)	(226,883)	113,990	(1,253,939)	(752,674.26)	(957,410)	204,736
Net Operating Income	(15,049.62)	83,617	(98,667)	1,602,561	501,986.70	533,590	(31,603)
Net Non-Operating Income	(97,843.10)	(310,500)		(2,856,500)	(1,254,660.96)	(1,491,000)	236,339
		Ü	indicates an unfa	voravie variance			
Beginning Balance	7,464,526.64				8,099,504.63		
Net Surplus or (Deficit)	(112,892.72)				(752,674.26)		
Deposits Received	2,050.00				9,003.55		
Deposits Refunded	(1,926.00)				(4,076.00)		
Ending Balance	7,351,757.92			-	7,351,757.92		
Ending Datanee	1,551,151.52	0.00			7,001,707.92		
Cash Report Balance	7,351,757.92	0.00					
Customer Deposits	204,700.54					121,776.51	O.P.
•							
Operating Reserve	2,000,000.00					7,229,981.41	UP .
Capital Projects Reserve	4,000,000.00					7,351,757.92	
Debt Service Reserve	0.00						
Net Funds Available	1,147,057.38						

HARRIS COUNTY M.U.D. # 132 Operating Budget for Fiscal Year Ending 5/31/2022 Comparison as of 11/18/2021 Breakout of Expenditures

						5 months	
	Cu	rrent Period		Annual		Fiscal `	rear-to-Dat∈
	Actual	Budget	Variance	Budget	Actual	Budget	Variance
EXPENDITURES							
DISTRICT MANAGEMENT	42,891.63	1,100.00	(41,792)	55,183	52,600.38	5,995	(46,605)
Director Fees	750.00	1,200.00	450	13,350	6,300.00	6,000	(300)
Payroll Tax	-57.37	-100.00	(43)	503	757.34	(5)	(762)
Election Expense	0.00	0.00	o	3,000	0.00	0	0
Travel Expenses/Registration	0.00	0.00	0	650	3,344.04	0	(3,344)
Membership Dues	700.00	0.00	(700)	680	700.00	0	(700)
Insurance & Bonds	41,499.00	0.00	(41,499)	37,000	41,499.00	0	(41,499)
DISTRICT CONSULTANTS	31,892.20	30,435.00	(1,457)	330,720	158,129.72	150,675	(7,455)
Legal Fees	6,540.33	5,000.00	(1,540)	60,000	30,174.22	23,000	(7,174)
Auditing Fees	0.00	5,000.00	5,000	17,500	17,500.00	17,500	0
Engineering - General	11,027.33	7,000.00	(4,027)	92,000	41,573.46	43,000	1,427
Financial Advisor Fees	0.00	0.00	0	0	0.00	0 675	0
Accounting Fees	2,650.00	1,935.00	(715)	23,220	10,422.50	9,675	(748)
Operator	11,674.54	11,500.00	(175)	138,000	58,459.54	57,500.00 57,500	(960)
Operator Fees - General	11,674.54	11,500.00	(175)	138,000	58,459.54	57,500 0	(960)
Operator Fees - Special	0.00	0.00	0	0	0.00	U	0
DISTRICT OPERATIONS	332,554.57	262,648.00	(69,907)	2,847,836	1,259,633.37	1,236,540	(23,093)
Repairs and Maintenance	51,867.87	70,000.00	18,132	840,000	393,201.71	350,000	(43,202)
R&M - Water Plant	12,143.48	15,000.00	2,857	180,000	47,571.21	75,000	27,429
R&M - Water Distribution	22,506.23	25,000.00	2,494	300,000	233,750.83	125,000	(108,751)
R&M - Wastewater Collection	17,218.16	25,000.00	7,782	300,000	111,879.67	125,000	13,120
R&M - Storm Water Collection	0.00	5,000.00	5,000	60,000	0.00 0.00	25,000 0	25,000
R&M - General	0.00	0.00	0	200.000		=	0
Atascocita Central Plant Purchased Sewer Service "B"	38,532.38	38,698.00	166	396,886	<b>92,039.25</b> 106,873.15	<b>125,990</b> 106,800	33,951
Purchased Sewer Service B  Purchased Sewer Service "C"	21,374.63 17,157.75	21,360.00 17,338.00	(15)	256,330 208,056	86,034.15	86,690	(73) 656
	0.00	0.00	180 0	-67,500	-100,868.05	(67,500)	936 33,368
Major Repairs / Adjustments R&M - Shared Lift Stations **	0.00	2,500.00	2,500	30,000	40,599.18	12,500	(28,099)
Bulk Water Purchased	0.00	0.00	2,500	0.000	0.00	12,500	(20,099)
Laboratory Fees	441.10	500.00	<i>59</i>	6,000	2,260.46	2,500	240
Chemicals	2,477.75	3,000.00	522	36,000	20,084.10	15,000	(5,084)
Permits & Assessments	0.00	0.00	0	13,400	0.00	0,000	(5,004)
WHCRWA	226,213.05	127,000.00	(99,213)	1,274,500	592,796.25	625,500	32,704
Utilities	11,883.93	9,700.00	(2,184)	118,300	46,761.42	49,800	3,039
Office Expense, Postage	2,550.02	4,500.00	1,950	51,000	21,350.63	21,500	149
District Communications	0.00	250.00	250	3,750	0.00	1,250	1,250
Drainage Channel Maint(Stuckey's)	2,499.00	6,500.00	4,001	78,000	39,730.37	32,500	(7,230)
Miscellaneous	-3,910.53	0.00	3,911	0	10,810.00	0	(10,810)
NON-OPERATING	168,804.09	315,000	146,196	2,910,500	1,340,551	1,513,500	235,512
Cost of Taps and Inspections	14,284.71	1,500.00	(12,785)	19,000	20,683.51	8,500	(12,184)
Major Projects	121,823.90	275,000.00	153,176	2,435,000	1,125,449.91	1,295,000	232,112
131-151 Interconnect	0.00	0.00	0	0	0.00	0	0
WP#2 HPT Addition	0.00	0.00	0	0	0.00	0	0
Waterline Replacement Ph. 1	0.00	0.00	0	0	0.00	0	0
Waterline Replacement Ph. 2	74,898.46	210,000.00	135,102	1,470,000	817,887.78	1,050,000	232,112
Waterline Replacement Ph. 3	0.00	0.00	0	550,000	0.00	0	0
Lift Station Nos. 2 & 3 Rehab	0.00	0.00	0	180,000	98,658.00	180,000	81,342
Water Plant Rehabilitation	45,135.00	0.00	(45,135)	120,000	45,135.00	0	(45,135)
FM 1960 Utility Relocation	1,422.64	0.00	(1,423)	115,000	163,401.33	0 65,000	(163,401)
Smart Meters Weir & Slope Rebuild	367.80	65,000.00	64,632	115,000	367.80	05,000	64,632
Engineering on Major Projects	0.00 32,695.48	0.00 <b>38,500.00</b>	£ 00F	456,500	194,417.15	210,000	15 502
WP#2 HPT Addition	0.00	0.00	<i>5,805</i> 0	456,500	0.00	210,000	15,583 0
Waterline Replacement Ph. 2	8,100.00	10,000.00	1,900	60,000	46,000.00	50,000	4,000
Waterline Replacement Ph. 3	6,250.00	12,500.00	6,250	127,000	45,560.46	62,500	16,940
Waterline Replacement Ph. 4	0.00	0.00	0,230	120,000	0.00	02,500	10,940
Lift Station Nos. 2 & 3 Rehab	1,460.00	0.00	(1,460)	7,500	11,615.00	7,500	(4,115)
Water Plant Rehabilitation	9,126.11	0.00	(9,126)	30,000	15,845.17	10,000	(5,845)
FM 1960 Utility Relocation	6,000.00	0.00		00,000	73,637.15	60,000	(13,637,
Legal-FM 1960 Utility Reloc							
· · · · · · · · · · · · · · · · · · ·	650.00	15,000.00	14.350	100.000	650.00	19,000	18.350
RRA/ERA AWIA	650.00 1,109.37	15,000.00 1,000.00		100,000 12,000	1,109.37	19,000 1,000	18,350 (109)

HARRIS COUNTY M.U.D. # 132
Total Actuals for year end 5/31/2022
Recap of Revenues and Expenditures

Cash Report Balance Customer Deposits On File Operating Reserve Capital Projects Reserve Debt Service Reserve Net Funds Available	Beginning Balance SURPLUS OR (DEFICIT) Deposits Received Deposits Refunded Ending Cash Report Balance	TOTAL REVENUES TOTAL EXPENDITURES	Non-Operating Revenue Taps & Inspections Interest Income Miscellaneous	Water Revenue Sewer Revenue Surface Water Conversion Shared Lift Station (#1) Penalty & Interest Maintenance Taxes Strategic Partnership Rev Miscellaneous	REVENUES Operating Revenue
7,969,427 204,701 2,000,000 4,000,000 0 1,764,727	8,099,505 ( <b>131,954</b> ) 2,352 -475 7,969,427	379,498 511,453	2,820 2,406 415 0	32,113 49,907 71,499 6,307 5,105 0 211,645	Actuals June 376,678
7,827,820 204,701 2,000,000 4,000,000 0 1,623,120	7,969,427 ( <b>142,557</b> ) 1,480 -530 7,827,820	391,390 533,946	4,256 2,385 1,870.39	57,632 55,099 87,618 21,905 5,106 10,000 149,631	Actuals July 387,134
7,901,549 204,701 2,000,000 4,000,000 0 1,696,849	7,827,820 <b>72,639</b> 1,090 0 7,901,549	354,499 281,860	2,883 2,245 638 0	40,321 50,908 81,956 6,086 6,752 0 165,594	Actuals August 351,616
7,464,527 204,701 2,000,000 4,000,000 0 1,259,826	7,901,549 (437,909) 2,032 -1,145 7,464,527	469,603 907,512	4,969 4,525 444 0	79,758 59,063 121,955 0 6,420 5,000 192,437	Actuals September 464,634
7,351,758 204,701 2,000,000 4,000,000 0 1,147,057	7,464,527 (112,893) 2,050 -1,926 7,351,758	463,250 576,142	70,961 70,782 179 0	57,866 53,904 96,709 17,862 7,180 0 158,767	Actuals October 392,289
7,351,758 0 7,351,758	7,351,758 <b>0</b> 7,351,758	0 0	0		Actuals November
7,351,758 0 7,351,758	7,351,758 0 7,351,758	0 0	0		Actuals December
7,351,758 0 7,351,758	7,351,758 <b>0</b> 7,351,758	0 0	0		Actuals January 0
7,351,758 0 7,351,758	7,351,758 <b>0</b> 7,351,758	00	0		Actuals February
7,351,758 0 7,351,758	7,351,758 7,351,758 7,351,758 0 0 0	0 0	0		Actuals March
7,351,758 7,351,758 7,351,758  0 0 0  7,351,758 7,351,758 7,351,758	7,351,758 0 7,351,758	0 0	0		Actuals April 0
7,351,758       7,351,758       7,351,758       7,351,758       7,351,758       1,023,503       10,000,000       10,000,000       20,000,000       20,000,000       0	7,351,758 0 7,351,758	0 0	0		Forecast May 0
7,351,758 1,023,503 10,000,000 20,000,000 0 -23,671,745	8,099,505 ( <b>752,674</b> ) 9,004 -4,076 7,351,758	2,058,240 2,810,914	85,890 82,344 3,546 0	267,691 268,881 459,737 52,160 30,563 15,000 878,075	Total Actuals 1,972,350

Cost of Taps and Inspections Major Projects 131-151 Interconnect WP#2 HPT Addition Waterline Replacement Ph. 1 Waterline Replacement Ph. 3 Lift Station Nos. 2 & 3 Rehab Water Plant Rehabilitation FM 1960 Utility Relocation Smart Meters Weir & Slope Rebuild Engineering on Major Projects WP#2 HPT Addition Waterline Replacement Ph. 2 Waterline Replacement Ph. 3 Waterline Replacement Ph. 4 Lift Station Nos. 2 & 3 Rehab Water Plant Rehabilitation FM 1960 Utility Relocation Legal-FM 1960 Utility Relocation Legal-FM 1960 Utility Relocation Legal-FM 1960 Utility Relocation	Atascocita Central Plant Purchased Sewer Service "B" Purchased Sewer Service "C" Major Repairs / Adjustments Shared Lift Stations Operations Bulk Water Purchased Laboratory Fees Chemicals Permits & Assessments WHCRWA Utilities Office Expense, Postage District Communications Drainage Channel Maintenenace Miscellaneous*	DISTRICT OPERATIONS Repairs and Maintenance R&M - Water Plant R&M - Water Distribution R&M - Wastewater Collection R&M - Storm Water Collection R&M - General	DISTRICT CONSULTANTS Legal Fees Auditing Fees Engineering Fees Financial Advisor Fees Accounting Fees Operator Operator Fees - General Operator Fees - Special	EXPENDITURES DISTRICT MANAGEMENT Director Fees Payroll Tax Election Expenses Travel Expenses/Registration Membership Dues Insurance & Bonds
1,541 168,352 0 0 110,644 57,708 6 51,912 0 12,100 12,500 1,675 0 1,675 0 1,675 0 1,675 0 0 25,637	38,552 21,375 17,178 0 40,599 536 3,008 0 107,692 3,841 3,780 0 23,734 0	246,721 24,979 4,492 15,671 4,816 0	38,420 3,573 14,000 7,578 0 1,935 11,335 11,335	Actuals June 4,506 2,100 367 0 2,039 0 0
1,135 215,563 0 0 0 174,613 0 40,950 0 40,950 0 0 48,527 0 8,100 14,090 14,090 1,105 4,364 18,000 0 2,868 533,946	37,992 21,375 16,617 0 0 678 4,580 93,156 144 4,880 0 1,999 0 1,999	236,355 92,927 9,920 59,704 23,303 0	29,251 7,447 0 8,071 0 1,968 11,765 11,765	Actuals July 3,115 1,500 (115) 0 1,730 0
1,589 0 0 1,589 0 1,589 0 0 0 0 0 0 0 0 0 0 0 0 0 0 0 0 0 0 0	38,282 21,375 16,907 0 0 0 606 2,952 0 20,300 19,337 4,201 0 0	147,128 61,450 4,416 29,913 27,121 0	25,431 5,191 0 6,101 0 1,935 12,205 12,205	Actuals August 970 1,050 (80) 0 0 0
3,723 618,122 0 0 456,143 0 161,979 0 (45,460) 0 9,600 6,250 0 9,600 0 6,250 0 0 0,600 0 0 0,250 0 0 0 0 0 0 161,979 0 0 0 0 0 0 0 161,979 0 0 0 0 0 0 0 0 0 0 0 0 0 0 0 0 0 0	(61,319) 21,375 18,174 (100,868) 0 0 7,066 145,435 11,556 5,941 0 11,498 14,721	296,875 161,978 16,599 105,957 39,422 0	33,135 7,423 3,500 8,796 0 1,935 11,480 11,480	Actuals September 1,118 900 643 0 (425) 0
14,285 121,824 0 0 74,898 0 45,135 1,423 368 368 32,695 0 32,695 0 6,250 6,250 1,460 9,126 6,000 6,100 6,000 1,100 6,100 6,000 1,100 6,000 1,100	38,532 21,375 17,158 0 0 441 2,478 2,478 2,26,213 11,884 2,550 0 226,213 11,884 2,550 0 2,499 (3,911)	332,555 51,868 12,143 22,506 17,218 0	31,892 6,540 0 11,027 0 2,650 11,675 11,675	Actuals October 42,892 750 (57) 0 0 0 700 41,499
o ° °	o o	0	0	Actuals November 0
· · · ·	•	0	0 0	Actuals December 0
o o o	0	0	0 0	Actuals January 0
o o o	• •	0	0 0	Actuals February 0
o o o		0	0 0	Actuals March 0
o o o	• •	0	0	Actuals April 0
0 0	0 0	00	0 0	Forecast May 0
20,684 1,125,450 0 0 817,888 0 98,658 45,135 163,401 368 0 388,834 194,417 46,000 45,560 0 11,615 15,845 73,637 650 1,109 2,810,914	92,039 106,873 86,034 -100,868 40,599 0 2,260 20,084 0 592,796 46,761 21,351 0 39,730 1,534,968	1,259,633 393,202 47,571 233,751 111,880 0	158,130 30,174 17,500 41,573 0 10,423 58,460 58,460	Total Actuals 52,600 6,300 757 0 3,344 700 41,499

# HC MUD 132 - City of Houston SPA Revenue

2013-2014	\$1,474,848.66
2014-2015	\$1,371,303.15
2015-2016	\$1,662,643.30
2016-2017	\$1,689,937.27
2017-2018	\$1,789,328.31

2018-2019				2019-2020			
Report date	Chck date	SPA date	<u>Amount</u>	Report date	Chck date	SPA date	<u>Amount</u>
7/19/2018	6/7/18	Mar 2018	177,157.32	7/18/2019	6/7/19	Mar 2019	152,017.84
8/16/2018	7/6/18	Apr 2018	132,507.43	8/15/2019	7/15/19	Apr 2019	139,490.52
9/20/2018	8/14/18	May 2018	144,374.99	9/19/2019	8/8/19	May 2019	138,741.56
10/18/2018	9/7/18	Jun 2018	158,981.06	10/17/2019	9/16/19	June 2019	161,104.01
11/15/2018	10/10/18	Jul 2018	132,991.92	11/21/2019	10/10/19	July 2019	136,418.68
12/13/2018	11/9/18	Aug 2018	132,986.54	12/19/2019	11/13/19	Aug 2019	133,792.89
1/17/2019	12/10/18	Sept 2018	147,739.96	1/16/2020	12/6/19	Sep 2019	155,461.86
2/21/2019	1/9/19	Oct 2018	145,314.89	2/20/2020	1/13/20	Oct 2019	137,557.60
3/21/2019	2/7/19	Nov 2018	129,390.52	3/19/2020	2/7/20	Nov 2019	149,539.09
4/18/2019	3/7/19	Dec 2018	196,350.53	4/16/2020	3/7/20	Dec 2019	205,115.59
5/16/2019	4/4/19	Jan 2019	113,547.83	5/21/2020	4/14/20	Jan 2020	125,736.55
6/20/2019	5/10/19	Feb 2019	132,871.83	6/18/2020	5/8/20	Feb 2020	113,811.76
	Total		\$1,744,214.82		Total		\$1,748,787.95

2020-2021				2021-2022			
Report date	Chck date	SPA date	<u>Amount</u>	Report date	Chck date	SPA date	<u>Amount</u>
7/16/2020	7/10/20	Mar 2020	147,691.11	7/15/2021	6/8/21	Mar 2021	211,645.44
8/20/2020	7/10/20	Apr 2020	122,005.57	8/19/2021	7/12/21	Apr 2021	149,631.07
9/17/2020	8/7/20	May 2020	148,029.99	9/16/2021	8/9/21	May 2021	165,594.24
10/15/2020	9/10/20	Jun 2020	169,937.67	10/21/2021	9/9/21	Jun 2021	192,436.73
11/19/2020	10/14/20	Jul 2020	138,251.12	11/18/2021	10/11/21	Jul 2021	158,767.15
12/17/2020	11/6/20	Aug 2020	138,697.72				
1/21/2021	12/7/20	Sept 2020	164,238.83				
2/18/2021	1/8/21	Oct 2020	141,481.17				
3/18/2021	2/5/21	Nov 2020	147,791.40				
4/15/2021	3/5/21	Dec 2020	205,706.02				
5/20/2021	4/8/21	Jan 2021	130,554.68				
6/16/2021	5/7/21	Feb 2021	128,503.35				
	Total		\$1,782,888.63		Total		\$878,074.63

Total Collected \$14,142,026.72



Water District Bookkeeping

11/17/2021

Billing OCTOBER 2021

# HARRIS COUNTY MUNICIPAL UTILITY DISTRICT # 132

#### PRORATA SHARE OF COSTS FOR 8411 FM 1960 E LIFT STATION #1

Billing for invoices pa	aid through cash reports for:	HC #132	HC #151	HC #153	Total	
SEPTEMBER 2021						_
End of Fiscal Year 5	/31/22	2,058	380	1,292	3,729	Connections
		55.18%	10.18%	34.64%	100.00%	
	<u>UTILITIES</u>					CK#
9/21-10/20/21	Hudson Energy @8411 FM1960E	1,292.21	238.40	811.20	2,341.81	11250
	Hudson Energy @8411 FM1960E	0.00	0.00	0.00	0.00	
9/23-10/20/21	CenterPoint @8411 FM1960E 6989363-4	13.86	2.56	8.70	25.12	11249
	CenterPoint @8411 FM1960E 6989363-4	0.00	0.00	0.00	0.00	
	<u>OPERATIONS</u>					
9/1-9/30/21	Repairs and Maintenance LS1/ST	8,201.38	1,513.05	5,148.53	14,862.96	1009
Oct	Mowing LS1 Stuckeys inv	33.11	6.11	20.78	60.00	1012
	Mowing LS1 Stuckeys inv	0.00	0.00	0.00	0.00	
	CURRENT BALANCE DUE	9,540.56	1,760.11	5,989.22	17,289.89	<del>.</del> . ·
	PRIOR BALANCE DUE		0.00	0.00		
	TOTAL BALANCE DUE		1,760.11	5,989.22		

Please make your check payable to: Harris County MUD #132 c/o Myrtle Cruz, Inc 3401 Louisiana Street Ste 400 Houston, TX 77002-9552

If you have any questions, please don't hesitate to call or email: Karrie Kay, bookkeeper for the district 713-759-1368 x125 karrie kay@mcruz.com

HC MUD 132 TexStar Logic Rate Sheet

•	$\sim$	$\sim$	$\sim$	_	$\sim$
L	.OG	IU.	U	к	J

Report date	Rate	Net.Asset.Value.	<b>Deposits</b>	<u>Deposits</u> <u>Withdrawals</u>		Market Balance
2016 AVG/Total	0.6951	1.000280	\$2,157,027.62	-\$377,981.89	\$1,779,045.73	\$1,779,492.27
2017 AVG/Total	1.1643	1.020593	\$1,544,156.21	\$0.00	\$3,323,201.94	\$3,908,750.12
2018 AVG/Total	2.0575	1.275583	\$2,303,394.52	\$0.00	\$5,626,596.46	\$7,314,575.40
2019 AVG/Total	2.3387	1.150061	\$1,149,687.06	\$1,546,381.64	\$8,322,665.16	\$8,323,214.46
2020 AVG/Total	0.7475	1.000779	\$569,625.62	-\$2,524,678.87	\$6,367,611.91	\$6,369,719.59
Current Year						
1/31/2021	0.1289	1.000160	\$705.63	\$0.00	\$6,368,317.54	\$6,369,336.47
2/28/2021	0.1007	1.000150	\$0.00	\$0.00	\$6,368,317.54	\$6,369,272.79
3/31/2021	0.0964	1.000145	\$491.79	\$0.00	\$6,368,809.33	\$6,369,732.81
4/30/2021	0.0113	1.00013	\$966.86	\$0.00	\$6,369,776.19	\$6,370,604.26
5/31/2021	0.0100	1.00011	\$0.00	-\$100,000.00	\$6,269,776.19	\$6,270,465.87
6/30/2021	0.0607	1.00040	\$409.09	-\$150,000.00	\$6,120,185.28	\$6,122,633.35
7/31/2021	0.0518	1.000055	\$305.63	-\$155,000.00	\$5,965,490.91	\$5,965,819.01
8/31/2021	0.0389	1.000054	\$272.83	\$0.00	\$5,965,763.74	\$5,966,085.89
9/30/2021	0.0364	1.000038	\$200.21	-\$500,000.00	\$5,465,963.95	\$5,466,171.66
10/31/2021	0.0359	0.999950	\$178.61	\$0.00	\$5,466,142.56	\$5,465,869.25

#### INVESTMENT REPORT, AUTHORIZATION AND REVIEW

Report for

Harris County MUD #132 AAAm

Prepared for the reporting period ("Period") from

10/1/2021

to

10/31/2021

/ V V \									
Investment Pools	Rate	Beginning Value for Period (		Gain (Loss) to	Deposits or	Ending Value for Period		eriod	
fund		Book	N.A.V.	Market	Market Value	(Withdrawals)	Book	N.A.V.	Market
OP Logic (TexStar)	0.0359%	5,465,963.95	1.00004	5,466,171.66	0.00	178.61	5,466,142.56	0.999950	5,465,869.25
	0.0359%	5,465,963.95		5,466,171.66	0.00	178.61	5,466,142.56		5,465,869.25

Certificates of Deposits		Purchase	Term in	Begin Value	Interest accrued	Deposits or	Ending Value	Date of	Date of
fund		Value	Days	for Period	this period	(Withdrawals)	for Period	Purchase	Maturity
OA Spirit of Texas	0.20%	244,343.38	181	244,639.27	(53.55)	0.00	244,585.72	2/22/2021	8/22/2021
OA Veritex Bank	0.30%	244,673.62	365	244,758.08	62.34	0.00	244,820.42	8/20/2021	8/20/2022
OA Wallis State Bank	0.25%	240,000.00	365	240,340.27	50.96	0.00	240,391.23	3/8/2021	3/8/2022
OA Texan Bank	0.45%	241,564.66	365	241,817.81	94.90	0.00	241,912.71	7/8/2021	7/8/2022
OA Allegiance Bank	0.25%	240,000.00	365	240,437.26	50.96	0.00	240,488.22	1/8/2021	1/8/2022
	0.3672%	1,210,581.66	365	1,211,992.69	205.61	0.00	1,212,198.30		148
total investments	0.0712%	6,676,545.61	365	6,678,164.35	205.61	178.61	6,678,340.86	wam:	28

Compliance Statement.

The investments (reported on above) for the Period are in compliance with the investment strategy expressed

in the District's Investment Policy and the Public Funds Investment Act.

Review.

This report and the District's Investment Policy are submitted to the Board for its review and to make any changes

thereto as determined by the Board to be necessary and prudent for the management of District funds.

Signatures.

Myrtle Cruz, Inc. Vinvest.xls version 2.4

Investment Officer

(please sign & date)

Mary Jarmon - Recent PFIA Training Date: 10/20/21

Karrie Kay

# **Deposit / Collateral Report by District**

**HARRIS COUNTY MUD 132** 

**BBVA** 

Γax ID - Pledge:

746246462-20158

Pledge Date:

10/01/2021

1st, Consultant:

MCI-MYRTLE CRUZ, INC.

Accounts Through:

9/30/2021 10:00 PM

2nd. Consultant:

Memo Posts Through: NO MEMO POSTS

# **Deposits**

Interest Account

Total Depos	sits		\$368,049.25	\$0.00	\$368,049.25	
Subtotal In	terest Account		\$368,049.25	\$0.00	\$368,049.25	
2516150486	Interest Account		\$40,495.11	\$0.00	\$40,495.11	
<u>Acct No</u> 3000053314	<u>Funds Type</u> Interest Account	<u>Class</u>	<u>Balance</u> \$327,554.14	<u>Interest</u> \$0.00	<u>Total</u> \$327,554.14	

# **Securities**

Total Securities Pledge	d			1,300,000	\$1,300,000.00
FHLB-A-LO CH	163320	11/04/2021	06/24/2021 02:25 PM	1,300,000	\$1,300,000.00
Agency Custodia	n CUSIP	Maturity Date	Date Pledged	<u>Units Pledged</u>	Market Value

#### **DEPOSIT / COLLATERAL POSITION CALCULATION**

Subtotal Interest Deposits Subtotal Non-Interest Deposits Subtotal Bond Fund Deposits	\$368,049.25 \$0.00 \$0.00
TOTAL DEPOSITS LESS APPLICABLE FDIC	\$368,049.25
Subtotal Interest Deposits	\$250,000.00
Subtotal Non-Interest Deposits	\$0.00
Subtotal Bond Fund Deposits	\$0.00
Deposits Requiring Collateral	\$118,049.25
TOTAL SECURITIES PLEDGED	\$1,300,000.00
DEPOSIT COLLATERAL POSITION - 100%	\$1,181,950.75
DEPOSIT COLLATERAL POSITION - 105%	\$1,176,048.29
<del></del>	1,101%





Harris County MUD 132
Operations Report for the month of
October
11/18/2021

Allen Jenkins Senior Account Manager

# **Executive Summary**

# **Previous Meeting Action Item Status**

Item	Location	Description	Status

# **Current Items Requiring Board Approval**

Request	Location	Description	Est. Cost

# **Compliance Summary**

- Water Distribution -- Monthly Bacteriological Samples were taken throughout the district. All came back compliant (no coliform found; no E. coli found).
- Current Annual Avg. CL2 Res.1.92 Mg/l
- Wastewater Collection All Compliant

#### **Operations Summary:**

- Potable Water Production
- Total water Billed for the month 23,591,000
- Total water Pumped for the month 27,776,000
- Accountability 92.2%
- Potable Water Distribution
- Purchased Temp. meter for district
- Repaired 1 water line leak
- Repaired Air Compressor at WP # 1
- Performed Well testing at WP # 1 & 2

- Replaced the timer for the well at WP #
- Ran new air line for HPT # 1 at WP # 1
- Performed Miscellaneous repairs for TX dot Project

- Sanitary Sewer Collection
- Replaced lights at LS # 1
- Cleaned LS # 1 Per PM schedule
- Replaced the check valve at LS # 1
- Purchased degreaser for sewer line in district
- Builder Services / Inspection
- Customer Care
- Delinquent letters mailed 85 on 10/11
- Delinquent Tags Hung 33 on 10/26
- Disconnects for non-Payment 6 on 11/2
- There are no accounts for Consideration to write offs this month.
- There are no accounts for Consideration to send to Collections this month.



BASIC OPERATIONS	OPERATIONS EXPENSES:			October 2021	5 MONTHS YTD
POSTAGE, MAILING, COPIES, ETC.   2,198.38   19,488.75   SWATER TAPS NO.   0 RESIDENTIAL, 3 COMMERCIAL   1,184.71   14,84.71   14,84.71   SEWER TAPS NO.   0 RESIDENTIAL, 0 COMMERCIAL   0.00					
WATER TAPS NO. 0 RESIDENTIAL, 3 COMMERCIAL					
SEWER TAPS NO			COMMERCIAL		
WATER PLANT MAINTENANCE				,	,
WATER LINE MAINTENANCE   23,685.01   398,840.96   SEWER LINE MAINTENANCE/DRAINAGE DITCH   2,028.56   33,504.75   TEMPORARY METER   0,000   0		o recorder inte, o o	, O. W		
SEWER LINE MAINTENANCE/DRAINAGE DITCH   2,028.56   33,504.75     TEMPORARY METER					
TEMPORARY METER	_	NAGE DITCH			· ·
BUILDER LOT INSPECTION				•	· I
LIFT STATION MAINTENANCE					
ADMINISTRATIVE					
TOTAL AMOUNT INVOICED   \$84,734.79   \$691,531.72				,	
MAINTENANCE COSTS FOR LIFT STATION NUMBER 1	_				
MAINTENANCE COSTS FOR LIFT STATION NUMBER 1	OKEDIT WEWO			0.00	0.00
MAINTENANCE COSTS FOR LIFT STATION NUMBER 1	TOTAL AMOUNT INVOICED			\$84 734 70	\$691 531 72
### BUILDER DAMAGES   CURRENT 30-60 DAYS   60-90 DAYS   OVER 90 DY    CITY OF HOUSTON   \$0.00   \$0.00   \$0.00   \$16,369.06    WEBBER, LLC   \$1,153.35   \$0.00   \$0.00   \$0.00   \$0.00    \$0.00   \$0.00   \$0.00   \$0.00   \$0.00    \$0.00   \$0.00   \$0.00   \$0.00   \$0.00    \$0.00   \$0.00   \$0.00   \$0.00   \$0.00    \$0.00   \$0.00   \$0.00   \$0.00   \$0.00    \$0.00   \$0.00   \$0.00   \$0.00   \$0.00    \$0.00   \$0.00   \$0.00   \$0.00   \$0.00    SEWER TAP FEES   0 RESIDENTIAL, 0 COMMERCI   0.00   \$520.00    OTHER FEES/TEMP MTR   0 RESIDENTIAL, 0 COMMERCI   0.00   \$0.00    ASSESSMENT FEES/BUILDER DEPOSIT   0.00   \$0.00    ENDING NUMBER OF WATER CONNECTIONS RESIDENTIAL   1742    ENDING NUMBER OF WATER CONNECTIONS COMMERCIAL   203    ENDING NUMBER OF SEWER CONNECTIONS   1853    WATER BILL RECEIVABLES  30 DAY   \$21,150.49   60 DAY   \$21,150.49   60 DAY   \$3,748.33	TOTAL AMOUNT INVOICED			ΨΟΨ,1ΟΨ.13	ψ051,001.72
CITY OF HOUSTON \$0.00 \$0.00 \$0.00 \$16,369.06 WEBBER, LLC \$1,153.35 \$0.00	MAINTENANCE COSTS FOR LIFT S	TATION NUMBER 1		\$14,862.96	\$83,473.07
WEBBER, LLC \$1,153.35 \$0.00 \$0	BUILDER DAMAGES	CURRENT :	30-60 DAYS	60-90 DAYS	OVER 90 DY
WEBBER, LLC \$1,153.35 \$0.00 \$0					
\$0.00 \$0.00		7	\$0.00	\$0.00	\$16,369.06
\$0.00 \$0.00	WEBBER, LLC		•		•
\$0.00 \$0.00 \$0.00 \$0.00 \$0.00 \$0.00  TAP ACTIVITES  WATER TAP FEES 0 RESIDENTIAL, 0 COMMERCI \$0.00 \$1,615.00 SEWER TAP FEES 0 RESIDENTIAL, 0 COMMERCI 0.00 \$520.00 OTHER FEES/TEMP MTR 0 RESIDENTIAL, 0 COMMERCI 0.00 \$0.00 ASSESSMENT FEES/BUILDER DEPOSIT 0.00 \$0.00 ENDING NUMBER OF WATER CONNECTIONS RESIDENTIAL 1742 ENDING NUMBER OF WATER CONNECTIONS COMMERCIAL 203 ENDING NUMBER OF SEWER CONNECTIONS TABSON TECHNOLOGY TO SET TO SEWER CONNECTIONS TO SET TO SEWER CONNECTIONS TO SET TO S		\$0.00			
TAP ACTIVITES         WATER TAP FEES       0 RESIDENTIAL, 0 COMMERCI       \$0.00       \$1,615.00         SEWER TAP FEES       0 RESIDENTIAL, 0 COMMERCI       0.00       \$520.00         OTHER FEES/TEMP MTR       0 RESIDENTIAL, 0 COMMERCI       0.00       \$0.00         ASSESSMENT FEES/BUILDER DEPOSIT       0.00       \$0.00         ENDING NUMBER OF WATER CONNECTIONS RESIDENTIAL       1742         ENDING NUMBER OF WATER CONNECTIONS COMMERCIAL       203         ENDING NUMBER OF SEWER CONNECTIONS       1853          WATER BILL RECEIVABLES         30 DAY       \$21,150.49         60 DAY       \$3,748.33		\$0.00	•	· ·	\$0.00
WATER TAP FEES         0 RESIDENTIAL, 0 COMMERCI         \$0.00         \$1,615.00           SEWER TAP FEES         0 RESIDENTIAL, 0 COMMERCI         0.00         \$520.00           OTHER FEES/TEMP MTR         0 RESIDENTIAL, 0 COMMERCI         0.00         \$0.00           ASSESSMENT FEES/BUILDER DEPOSIT         0.00         \$0.00           ENDING NUMBER OF WATER CONNECTIONS RESIDENTIAL         1742           ENDING NUMBER OF WATER CONNECTIONS COMMERCIAL         203           ENDING NUMBER OF SEWER CONNECTIONS         1853           WATER BILL RECEIVABLES           30 DAY         \$21,150.49           60 DAY         3,748.33		\$0.00	\$0.00	\$0.00	\$0.00
WATER TAP FEES         0 RESIDENTIAL, 0 COMMERCI         \$0.00         \$1,615.00           SEWER TAP FEES         0 RESIDENTIAL, 0 COMMERCI         0.00         \$520.00           OTHER FEES/TEMP MTR         0 RESIDENTIAL, 0 COMMERCI         0.00         \$0.00           ASSESSMENT FEES/BUILDER DEPOSIT         0.00         \$0.00           ENDING NUMBER OF WATER CONNECTIONS RESIDENTIAL         1742           ENDING NUMBER OF WATER CONNECTIONS COMMERCIAL         203           ENDING NUMBER OF SEWER CONNECTIONS         1853           WATER BILL RECEIVABLES           30 DAY         \$21,150.49           60 DAY         3,748.33					
WATER TAP FEES         0 RESIDENTIAL, 0 COMMERCI         \$0.00         \$1,615.00           SEWER TAP FEES         0 RESIDENTIAL, 0 COMMERCI         0.00         \$520.00           OTHER FEES/TEMP MTR         0 RESIDENTIAL, 0 COMMERCI         0.00         \$0.00           ASSESSMENT FEES/BUILDER DEPOSIT         0.00         \$0.00           ENDING NUMBER OF WATER CONNECTIONS RESIDENTIAL         1742           ENDING NUMBER OF WATER CONNECTIONS COMMERCIAL         203           ENDING NUMBER OF SEWER CONNECTIONS         1853           WATER BILL RECEIVABLES           30 DAY         \$21,150.49           60 DAY         3,748.33					
SEWER TAP FEES       0 RESIDENTIAL, 0 COMMERCI       0.00       \$520.00         OTHER FEES/TEMP MTR       0 RESIDENTIAL, 0 COMMERCI       0.00       \$0.00         ASSESSMENT FEES/BUILDER DEPOSIT       0.00       \$0.00         ENDING NUMBER OF WATER CONNECTIONS RESIDENTIAL       1742         ENDING NUMBER OF WATER CONNECTIONS COMMERCIAL       203         ENDING NUMBER OF SEWER CONNECTIONS       1853    WATER BILL RECEIVABLES         30 DAY       \$21,150.49         60 DAY       3,748.33	TAP ACTIVITES				
SEWER TAP FEES       0 RESIDENTIAL, 0 COMMERCI       0.00       \$520.00         OTHER FEES/TEMP MTR       0 RESIDENTIAL, 0 COMMERCI       0.00       \$0.00         ASSESSMENT FEES/BUILDER DEPOSIT       0.00       \$0.00         ENDING NUMBER OF WATER CONNECTIONS RESIDENTIAL       1742         ENDING NUMBER OF WATER CONNECTIONS COMMERCIAL       203         ENDING NUMBER OF SEWER CONNECTIONS       1853    WATER BILL RECEIVABLES         30 DAY       \$21,150.49         60 DAY       3,748.33		0 RESIDENTIAL. 0	COMMERCI	\$0.00	\$1,615.00
OTHER FEES/TEMP MTR 0 RESIDENTIAL, 0 COMMERCI 0.00 \$0.00 ASSESSMENT FEES/BUILDER DEPOSIT 0.00 \$0.00 ENDING NUMBER OF WATER CONNECTIONS RESIDENTIAL 1742 ENDING NUMBER OF WATER CONNECTIONS COMMERCIAL 203 ENDING NUMBER OF SEWER CONNECTIONS 1853  WATER BILL RECEIVABLES  30 DAY \$21,150.49 60 DAY \$3,748.33				•	
ASSESSMENT FEES/BUILDER DEPOSIT 0.00 \$0.00 ENDING NUMBER OF WATER CONNECTIONS RESIDENTIAL 1742 ENDING NUMBER OF WATER CONNECTIONS COMMERCIAL 203 ENDING NUMBER OF SEWER CONNECTIONS 1853  WATER BILL RECEIVABLES  30 DAY \$21,150.49 60 DAY 3,748.33					
ENDING NUMBER OF WATER CONNECTIONS RESIDENTIAL ENDING NUMBER OF WATER CONNECTIONS COMMERCIAL ENDING NUMBER OF SEWER CONNECTIONS  WATER BILL RECEIVABLES  30 DAY 60 DAY 3,748.33			·····—· · • ·		
ENDING NUMBER OF WATER CONNECTIONS COMMERCIAL ENDING NUMBER OF SEWER CONNECTIONS  WATER BILL RECEIVABLES  30 DAY 60 DAY 3,748.33			NTIAL	2.00	
WATER BILL RECEIVABLES  30 DAY 60 DAY  1853  **Page 1453  1853  **Page 1455  **Page					
30 DAY \$21,150.49 60 DAY \$3,748.33					
30 DAY \$21,150.49 60 DAY \$3,748.33	WATER BILL RECEIVABLES				
60 DAY 3,748.33					\$21,150.49
· · · · · · · · · · · · · · · · · · ·					
	90 DAY				2,582.23

# **WATER PLANT OPERATIONS:**

	BEGINNING	ENDING	GALLONS	GALLONS
TOTAL WATER PUMPED	9/30/2021	10/27/2021	27,776,000	165,631,000
AMOUNT FLUSHED & WATER BREA	KS & 151 Interconi	nect	2,040,800	7,857,225
AMOUNT BILLED			23,591,000	139,132,000
ESTIMATED INTERCONNECTION US	SAGE THIS PERIO	D FROM 152	0	0
PERCENT BILLED VS. PUMPED (INC	<b>LUDES INTERCO</b>	NN)	92.28%	88.74%
GALLONS COMMERCIAL, APARTME	NTS, IRRIGATION	ĺ	10,754,000	54,782,000
GALLONS RESIDENTAIL			12,722,000	84,025,000

# HARRIS COUNTY MUNICIPAL UTILITY DISTRICT NO. 132 MAJOR MAINTENANCE SUMMARY October 2021



# **LIFT STATION MAINTENANCE**

1. Replaced light bulbs and repaired lights at Lift Station 1 on August 18, 2021.

Cost: \$1,770.14

2. Cleaned Lift Station 1 on September 28, 2021 per preventative maintenance schedule.

Cost: \$6,050.84

3. Purchased materials and replaced check valve 1 at Lift Station 1 on October 11, 2021.

Cost: \$5,678.55



#### **SEWER LINE MAINTENANCE**

1. Purchased degreaser for the sanitary sewer mains in the District on October 4, 2021.

Cost: \$1,308.33



#### WATER LINE MAINTENANCE

1. Installed a 2" test tap on FM 1960 in front of Target on July 26, 2021.

Cost: \$1,371.97

2. Installed a 2" test tap on FM 1960 in front of Lupe Tortilla on July 26, 2021.

Cost: \$1,691.08

3. Locate and expose meter and box at 7811 FM 1960 East on October 12, 2021.

Cost: \$1,045.07

4. Isolated operated valves and pumped out hole during water main repairs at 19300 West Lake Houston Parkway on October 21, 2021

Cost: \$5,678.55

5. Purchased a temporary meter for the district on October 28, 2021.

Cost: \$1,573.00

# **WATER PLANT MAINTENANCE**

1. Investigated low gst level at Water Plant 1 on October 2, 2021. Rest the alarm, monitored the well and gst fill above low level.

Cost: \$1,217.42

2. Investigated the air compressor for HPT1 at Water Plant 1 on September 30, 2021 not running. Purchased and replaced the pressure switch and returned to service.

Cost: \$1,014.23

3. Performed well testing for well 2 and 3 at Water Plant 1 on October 15, 2021.

Cost: \$1,265.00

4. Purchased and replaced the timer for the well at Water Plant 1 on October 16, 2021.

Cost: \$1,652.09

5. Purchased materials and ran a new air line for HPT1 at Water Plant 1 on October 22, 2021.

Cost: \$1,344.57



#### **ADMINISTRATIVE MAINTENANCE**

1. There are no major maintenance items to report this month.



# TX DOT Repairs

1. Miscellaneous repairs for TX Dot Project

Cost: \$1,422.64



# HARRIS COUNTY MUNICIPAL UTILITY DISTRICT NO. 132 HISTORICAL MAJOR MAINTENANCE SUMMARY Oct-21

	WATER PLANT #1	
REPAIR DATE	DESCRIPTION	COST
	INSTALLED SECURITY SYSTEM	\$1,680.12
	REPAIR LEAK ON PO4 PUMP	\$685.36
	REPLACED BP3 OVERLOAD RELAY	\$740.74
	REPLACED MERCOID SWITCH REPLACED AIR LINE	\$975.87 \$600.49
Jui-15	INSTALLED WELL LOANER MOTOR	\$1,320.23
	REPAIRED WELL 1	\$53,468.64
Oct-15	WASHED AND CLEANED HPT	\$1,007.26
	INSTALLED WIRELESS PHONE SERVICE	\$741.03
	WIRED IN BOOSTER PUMP 1	\$549.83
	INSTALLED ALTITUDE GAUGE REPLACED 12" CHECK VALVE	\$591.72 \$3,424.14
Aug-16	INSTALL AUTO DIALER LOANER	\$3,424.14
Sep-16	CLEAN GST 1	\$15,892.56
Sep-16	REPAIRED ATS	\$4,949.32
	ANNUAL WELL TEST	\$550.00
	REPAIRED AUTO DIALER	\$1,615.31
	REPLACED SOIL AND SEED REMOVED MANWAY	\$1,354.62 \$546.88
Mar-17	CLEANED THE GST AND HPT	\$2,254.55
	REPAIRED BLEACH TANK DISPLAY	\$727.59
Apr-17	CONNECTED AIR COMPRESSOR TO HPT	\$1,504.71
Sep-17	REMOVED MANWAY	\$559.50
	REPAIRED BLEACH LINE	\$667.10
Aug-17	CLEANED THE GST	\$4,770.49
	REINSTALLED MANWAY	\$769.91
Sep-17	CLEANED GST AND HPT REPLACED BP CONTACTS & WP2	\$6,234.49 \$6,923.54
Nov-17	REMOVED MANWAY	\$6,923.54
	CLEANED THE GST	\$1,782.73
Sep-17	REPLACED WELL MOTOR	\$42,445.70
	REMOVED MANWAY	\$559.82
Dec-17	CLEANED GST 1, HPT 1 AND 3	\$3,054.39
	CLEANED WELL CONTACT	\$908.26
	REPAIRED HOA BP3 REINSTALLED MANWAY	\$624.88 \$873.74
	REPLACED GASKET, REINSTALLED MAN	
	REPLACED BATTERIES	\$585.43
	REINSTALLED MANWAY	\$891.83
	REPLACED MANWAY GASKET	\$858.36
	REMOVED MANWAY GST 2	\$836.65
Jun-18	CLEANED GST 2 REINSTALLED MANWAY	\$5,101.70 \$582.67
	REPLACED AIR CONDITIONER	\$1,117.29
Aug-18	REPLACED AIR COMPRESSOR BELT	\$2,257.20
	REPLACED BP2 PACKING	\$647.68
Nov-18	REPAIRED LEAKING AIR RELEASE VALVE	
	REPLACED SOFT START	\$10,621.02
	REPLACED AIR RELEASE VALVE	\$579.31
Jan-19	REPAIRED WELL MOTOR	\$29,801.20 \$877.35
May-19	REPLACED HOA SWITCH REPLACED BLEACH PUMP	\$2,400.00
	REPLACED BLEACH POMP	\$1,031.91
	INSTALLED BACKUP BLEACH PUMP	\$2,400.00
Aug-19	REPLACED SOIL FROM BLEACH LEAK	\$2,453.95
Oct-19	ADJUST A/C BELT	\$732.37
	CALIBRATE PLC	\$2,878.74
	REPLACE A/C BELT	\$1,274.35
	WELL TESTING REPLACED GENERATOR BATTERIES	\$1,210.00 \$1,147.01
	REPLACED BP4MOTOR	\$17,385.50
	REPAIRED GENERATOR EXHAUST	\$3,755.30
	PURCHASED BLEACH PUMP ROLLER	\$1,949.24
May-20	SEALED WELL BASE	\$617.11
Jun-20	REPAIRED BULK HEAD	\$508.83
	BYPASSED CONTROLS AND ADJUSTED SOFT STA	
	REPAIR LANSCAPE/SPRINKLER	\$2,725.80
	REPLACED HPT 3 PROBE ENCLOSURE	\$1,263.71
	REPLACED A/C PRESSURE SWITCH REPLACED WELL TIMER	\$1,014.23 \$1,652.09
Oct-21	REPLACED HPT1 AIR LINE	\$1,052.05
001-21	NEI DIOCO III II PAIN EINE	ψ1,044.01

LIFT STATION #1

COST  EM \$1,21.6 SWITCH \$716.8 GST2 \$23.3 SONNECTIONS \$566.7 \$2 BREAKER \$523.3 \$32,254.8 \$3 \$32.2 \$3.2 \$3.2 \$3.2 \$3.2 \$3.2 \$3.2 \$3.2
SWITCH 5716.8  (SST 2 SEARCH 523.3  CONNECTIONS 5850.7  \$2.2 BREAKER 523.3  MOTOR 1 \$12.00.6  SSEARCH 5816.3  MOTOR 1 \$15.00.6  SSEARCH 5816.3
SWITCH 5716.8  (SST 2 SEARCH 523.3  CONNECTIONS 5850.7  \$2.2 BREAKER 523.3  MOTOR 1 \$12.00.6  SSEARCH 5816.3  MOTOR 1 \$15.00.6  SSEARCH 5816.3
ONNECTIONS \$566.7 \$2 PREAKER \$5.277.6 \$3.227.4 \$5.277.5 \$1.267.4 \$5.277.5 \$1.267.4 \$5.277.5 \$1.267.4 \$1.267.5 \$1.267.4 \$1.267.5 \$
2 BREAKER \$1,227. 2 BREAKER \$1,227. \$2,302.6 \$3,637.7 \$3,202.6 \$4,815.3 \$4,819.5 \$4,199.5 \$1,099.5 \$1,099.5 \$1,099.5 \$1,099.5 \$1,099.5 \$3,601.5 \$3,
2 BREAKER \$5.977.0  MOTOR 1 \$32.30.2 6  MOTOR 3 \$4.199.5  OTOR 3 \$1.00.5  STANDER 5.00.7 5.5  MANWAY GST \$30.00.7
\$2,20,00 \$ \$38,08 \$ \$4,048 \$ \$
\$53.86   \$4,384.6   \$816.3
MOTOR 1  MOTOR 1  MOTOR 3  MOT
MOTOR 1 \$815.3 \$4.199.5 \$4.199.5 \$4.199.5 \$10.032 \$51.032 \$50.000 \$1.000
NSFER SWITC \$18,062 \$  OTOR 3 \$55,00 \$  STOR 3 \$55,00 \$  STOR 3 \$1,039 \$5  SERVICE \$1,00 \$1,00 \$1  SERVICE \$1,00 \$1  SER
CK \$1,039.5 \$20.00 \$20.
DTOR 3 5500.0 DTOR 3 514.05.8 5517.2 DTOR 3 51.40.8 55.06.2 S.50.6 S.50.
70TOR 3
OTOR 3 \$1,493.6 \$907.7 \$907.7 \$1,56.66.2 \$907.7 \$1,56.66.2 \$907.7 \$1,56.66.2
\$907.5 \$38.01.5 \$38.01.5 \$38.01.5 \$38.01.5 \$38.01.5 \$38.01.5 \$38.01.5 \$38.01.5 \$38.01.5 \$39.00 \$30.0
\$1,196.5 \$1,196.5 \$3,331.5 \$3,331.5 \$4,301.5 \$1,103.2 \$503.7 \$4,501.5 \$4,50
\$3,831.5 R TRANSFER \$559.1 1 AND 2 \$509.7 \$915.1 AANWAY GST \$1,103.2 \$51 \$3,995.6 RING \$77.6 BREAKER \$77.6 BREAKER \$77.6 BREAKER \$77.6 \$3,57.6 BREAKER \$4,79.7 3 STARTER \$4,232.1 2 SUPPORTS \$782.5 \$5,992.5 \$5,992.5
R TRANSFER \$559.1 1 1 AND 2 \$509.7 1 1 AND 2 \$509.7 1 1 AND 2 \$509.7 1 AND 3 \$509.5 1 1 AN
"1 AND 2 \$509.7"  \$515.1  ANWAY GST \$1.03.2  \$517.5  \$
ABNWAY GST \$1.02.2  ABNWAY GST \$1.02.2  ABST \$3.995.0  ABNEAKER \$77.6  BREAKER \$77.6  BREAKER \$1,742.5  LIGHT POLE \$486.7  SFORMER \$4,790.7  3 STARTER \$4,232.1  5 SUPPORTS \$736.2  \$5,902.5  \$5,904.5
AANWAY GST \$1,103.2 SST \$3,985.0 SING \$577.6 SPT.6.6 SPT.6.5 SPT.6.5 SPT.6.5 SPT.6.5 SPT.6.5 SPT.6.6 SPT.6.5 SPT.6.6 SPT.6.5 SPT.6.6 S
SST \$3,995.0  \$577.6  BREAKER \$716.3  ER \$1,742.5  LIGHT POLE \$46.7  NSFORMER \$4,790.7  3 STARTER \$4,222.1  SUPPORTS \$5,992.5  \$5,042.5
BREAKER \$716.3 ER \$1,742.5 LIGHT POLE \$846.7 SSFORMER \$4,790.7 2 3 STARTER \$4,232.1 D SUPPORTS \$736.2 \$5,992.5 \$5,041.6
ER \$1,742.5 LIGHT POLE \$846.7 SIŞFORMER \$4,790.7 P 3 STARTER \$4,232.1 D SUPPORTS \$736.2 \$5,992.5 \$5,041.6
LIGHT POLE \$846.7 NSFORMER \$4,790.7 2 3 STARTER \$4,232.1 0 SUPPORTS \$736.2 \$5,992.5 \$5,041.6
NSFORMER \$4,790.7 23 STARTER \$4,232.1 0 SUPPORTS \$736.2 \$5,992.5 \$5,041.6
9 3 STARTER \$4,232.1 D SUPPORTS \$736.2 \$5,992.5 \$5,041.6
SUPPORTS \$736.2 \$5,992.5 \$5,041.6
\$5,992.5 \$5,041.6
\$3.740.1
90,140.1
JCER \$1,146.4
\$1,063.4 \$612.6
CONTACTS \$1,637.4
VALVE \$2,490.4
AY \$859.6
\$4,950.0
.VE \$951.3
\$1,015.8
\$2,400.0 H PIPE \$617.1
H PUMP \$2,400.0
H PUMP \$2,400.0
\$1,123.2
\$543.1
Y \$840.0
LVE \$3,462.1
UBE \$873.5 ON \$2.964.0
JN \$2,964.0 \$1.576.1
GE \$3,365.6
TTERIES \$698.3
\$1,452.9
HPT \$1,182.5
R PACKING \$1,363.2
LTS BP2 \$2,066.6 ER \$1,656.5
\$1,441.3

REPAIR DATE	DESCRIPTION	COST
lan-15	INSTALLED SECURITY SYSTEM	\$1,288.06
	REPLACED GENERATOR BATTERIES	\$667.04
Inn 15	RESET GENERATOR ANNUCIATOR	\$610.57
Mor 15	RESET LIFT PUMP 3	\$1,482,46
	MONITORED LIFT STATION	\$3,005.93
	FABRICATED PANEL	\$830.67
	INSTALLED BATTERY CHARGER	\$555.10
Apr-16	DERAGGED LIFT PUMPS	\$2,080.85
May-16	REPLACED NATURAL GAS LINE	\$1,130.46
Jun-16	MODIFIED CHECK VALVE	\$756.50
	REINSTALLED LP3	\$1,629.18
	CLEANED LIFT STATION	\$28,429,56
Aug-16	CLEANED LP 1	\$1,402.69
Aug-16	CLEANED BOTH LPS	\$2,012.46
	PURCHASE LIFT PUMPS	\$85,987.55
Aug-16	PULL AND CLEAN LIFT PUMPS	\$1,903.75
Aug-16	INSTALL LP 3	\$1 280 70
Sep-16	REPLACED BREAKERS AND OVERLOADS	\$1,280.70 \$6,292.44
Jul-17	PULL AND CLEAN LP 1 AND 2	\$918.11
Aug-17	CLEANED LIFT STATION AFTER HURRICANE	\$9,682.83
Aug-17	REPLACED RELAYS REPLACED VENT	\$601.40
Sep-17	REPLACED VENT	\$2,133.56
C 47	REPLACED GENERATOR BATTERIES	\$1,091.78
		\$1,091.78
rep-18	PULLED AND CLEANED LIFT PUMPS	\$1,112.30
Jun-18	PULLED AND CLEANED LIFT PUMPS	\$847.71
	PULLED AND CLEANED LIFT PUMPS	\$955.02
Aug-18	REAPRIED GUIDE RAILS	\$1,067.00
Sep-18	PULL LP2	\$1,102.03
Oct-18	REPLACE DAMPENER	\$916.20
Oct-10	CLEANED LIFT STATION	\$5,459.65
	REPLACED SURGE PROTECTION	\$1,088.46
	INSTALLED CONTROL PANEL EXHAUST FAN	
Nov-18	REPAIRED RAILS	\$2,661.12
Nov-18	INSTALLED SOFT START	\$2,792.44
Jan-19	REPAIRED LIFT PUMP 2	\$17,500.57
Inn 10	WIRED IN AND TESTED LP2	\$566.81
	PULLED LP 1	\$989.51
	PURCHASED GUIDE RAIL BRACKET	3909.51
		\$825.00
Apr-19	REPAIRED LP 1	\$18,168.47
Apr-18	REPAIRED MIXER PUMPS	\$1,531.69
Apr-19	PULL LP 3	\$516.42
May-19	CLEANED LIFT STATION DUE TO GREASE	\$25,808.13
lun-19	REPLACED GENERATOR BATTERIES	\$643.69
	REPLACED LP3 CONTACTS	\$1,722.82
	PILLIP 2	\$1,053.77
Oct-19	WIRE IN AND TEST LP2	\$1,071.09
Oct-19	PICK UP/DELIVER MIXERS	\$536.03
Dec-19	REPAIRED LP2 CHECK VALVE	\$2,761.35
Dec-19	ADDITIONAL LS CLEANING	\$6,068.09
Feb-20	REPAIRED GUIDE RAIL	\$5,824.50
Mar-20	REPLACE AUTO DIALER KEYPAD	\$1,622.73
	PURCHASED/INSTALLED MIXERS	\$22,241.95
		922,241.00
Apr-20	CLEANED LIFT PUMPS	\$1,176.33
Apr-20	REPAIRED 2" AIR RELEASE VALVE	\$509.15
	DEWIRED LP 1	\$1,186.28
May-20	PULL AND CLEAN LP 1 AND 2	\$1,182.94
May-20	INSTALL SPARE LP	\$1,075.10
lun-20	CLEANED CHECK VALVE 1	\$1,279.05
	REPAIRED LP 1	\$24,109,38
Aug-20	NOTALIED DESIGN OF STREET	
	INSTALLED RENTAL GENERATOR	\$10,441.80
Sep-20	REPLACED FLOATS	\$1,184.21
	REPLACED MISSING GENERATOR CABLES	\$1,703.30
Nov-20	PULLED AND DELIVERED MIXERS TO SHOP	\$1,587.56
	CLEANED LS	\$8,764.38
Jan-21	GENERATOR RENTAL	\$9,026.56
Jan 24	CLEANED I C	\$10,369.09
Jan-21	CLEANED LS	\$10,369.09
гер-21	SET UP/TAKE DOWN GENERATOR	\$1,386.59
Apr-21	GENERATOR RENTAL	\$15,552.90
	CLEANED LS	\$17,577.94
May-21	CLEANED LS	\$9,294.96
	ANNUAL ELECTRICAL PM	\$1,059.43
May-24		
	GENERATOR RENTAL	\$8 023 40
Jun 24	GENERATOR RENTAL	\$8,023.40
	GENERATOR RENTAL GENERATOR RENTAL	\$4,011.70
Mar-21	GENERATOR RENTAL GENERATOR RENTAL GENERATOR RENTAL	\$4,011.70 \$8,023.40
Mar-21 Jul-21	GENERATOR RENTAL GENERATOR RENTAL GENERATOR RENTAL INSTALLED NEW VFD LP 3	\$4,011.70 \$8,023.40 \$5,473.63
Mar-21 Jul-21	GENERATOR RENTAL GENERATOR RENTAL GENERATOR RENTAL	\$4,011.70 \$8,023.40
Mar-21 Jul-21 Jul-21	GENERATOR RENTAL GENERATOR RENTAL GENERATOR RENTAL INSTALLED NEW VFD LP 3 DEWIRE AND PULL LP3	\$4,011.70 \$8,023.40 \$5,473.63
Mar-21 Jul-21 Jul-21 Jul-21	GENERATOR RENTAL GENERATOR RENTAL GENERATOR RENTAL INSTALLED NEW VFD LP 3 DEWIRE AND PULL LP3 CLEANED LS	\$4,011.70 \$8,023.40 \$5,473.63 \$1,014.00 \$9,270.77
Mar-21 Jul-21 Jul-21 Jul-21 Aug-21	GENERATOR RENTAL GENERATOR RENTAL GENERATOR RENTAL INSTALLED NEW VFD LP 3 DEWIRE AND PULL LP3 CLEANED LS GENERATOR RENTAL	\$4,011.70 \$8,023.40 \$5,473.63 \$1,014.00 \$9,270.77 \$8,023.40
Mar-21 Jul-21 Jul-21 Jul-21 Aug-21 Aug-21	GENERATOR RENTAL GENERATOR RENTAL GENERATOR RENTAL INSTALLED NEW VFD LP 3 DEWIRE AND PULL LP3 CLEANED LS GENERATOR RENTAL CLEANED AND REPAIRED GUIDE RAILS	\$4,011.70 \$8,023.40 \$5,473.63 \$1,014.00 \$9,270.77 \$8,023.40 \$2,750.00
Mar-21 Jul-21 Jul-21 Jul-21 Aug-21 Aug-21 Sep-21	GENERATOR RENTAL GENERATOR RENTAL GENERATOR RENTAL INSTALLED NEW VFD LP 3 DEWIRE AND PULL LP3 CLEANED LS GENERATOR RENTAL CLEANED AND REPAIRED GUIDE RAILS GENERATOR RENTAL	\$4,011.70 \$8,023.40 \$5,473.63 \$1,014.00 \$9,270.77 \$8,023.40 \$2,750.00 \$4,217.95
Mar-21 Jul-21 Jul-21 Jul-21 Aug-21 Aug-21 Sep-21 Sep-21	GENERATOR RENTIAL GENERATOR RENTIAL GENERATOR RENTIAL MISTALLEN DEW VFO LP 3 DEWIRE AND PULL LP 3 CLEANED LIS GENERATOR RENTIAL CLEANED LIS GENERATOR RENTIAL CLEANED AND REPARED GUIDE RAILS GENERATOR RENTIAL CLEANED AND FOLHECK VIALVE	\$4,011.70 \$8,023.40 \$5,473.63 \$1,014.00 \$9,270.77 \$8,023.40 \$2,750.00 \$4,217.95 \$1,457.50
Mar-21 Jul-21 Jul-21 Jul-21 Aug-21 Aug-21 Sep-21 Sep-21	GENERATOR RENTIAL GENERATOR RENTIAL GENERATOR RENTIAL MISTALLEN DEW VFO LP 3 DEWIRE AND PULL LP 3 CLEANED LIS GENERATOR RENTIAL CLEANED LIS GENERATOR RENTIAL CLEANED AND REPARED GUIDE RAILS GENERATOR RENTIAL CLEANED AND FOLHECK VIALVE	\$4,011.70 \$8,023.40 \$5,473.63 \$1,014.00 \$9,270.77 \$8,023.40 \$2,750.00 \$4,217.95 \$1,457.50
Mar-21 Jul-21 Jul-21 Jul-21 Aug-21 Aug-21 Sep-21 Sep-21 Aug-21	GENERATOR RENTAL GENERATOR RENTAL GENERATOR RENTAL NESTALLEN DEW VPG LP 3 DEWIRE AND PULL LP3 CLEANED LS GENERATOR RENTAL CLEANED AND REPAIRED GUIDE RAILS GENERATOR RENTAL CLEANED LP1 CHECK VALVE REPLACED LIGHT BULBS	\$4,011.70 \$8,023.40 \$5,473.63 \$1,014.00 \$9,270.77 \$8,023.40 \$2,750.00 \$4,217.95 \$1,457.50 \$1,770.14
Mar-21 Jul-21 Jul-21 Aug-21 Aug-21 Sep-21 Sep-21 Sep-21 Sep-21	GENERATOR RENTIAL GENERATOR RENTIAL GENERATOR RENTIAL INSTALLED NEW YED 73 DEWINE AND PULL LP3 CLEAMED LS GENERATOR RENTIAL GENERATOR RENTIAL CLEAMED AND REPARKED GUIDE RAILS GENERATOR RENTIAL CLEAMED AND REPARKED GUIDE RAILS GENERATOR RENTIAL CLEAMED LAY GENERATOR RENTIAL CLEAMED LAY GENERATOR SENTIAL CLEAMED LAY GENERATOR SENTIAL CLEAMED LAY GENERATOR SENTIAL CLEAMED LS	\$4,011.70 \$8,023.40 \$5,473.63 \$1,014.00 \$9,270.77 \$8,023.40 \$2,750.00 \$4,217.95 \$1,457.50 \$1,770.14 \$6,050.84
Mar-21 Jul-21 Jul-21 Jul-21 Aug-21 Sep-21 Sep-21 Sep-21 Sep-21 Sep-21	GENERATOR RENTAL GENERATOR RENTAL GENERATOR RENTAL NESTALLEN DEW VPG LP 3 DEWIRE AND PULL LP3 CLEANED LS GENERATOR RENTAL CLEANED AND REPAIRED GUIDE RAILS GENERATOR RENTAL CLEANED LP1 CHECK VALVE REPLACED LIGHT BULBS	\$4,011.70 \$8,023.40 \$5,473.63 \$1,014.00 \$9,270.77 \$8,023.40 \$2,750.00 \$4,217.95 \$1,457.50 \$1,770.14
Mar-21 Jul-21 Jul-21 Aug-21 Aug-21 Sep-21 Sep-21 Sep-21 Sep-21	GENERATOR RENTIAL GENERATOR RENTIAL GENERATOR RENTIAL INSTALLED NEW YED 73 DEWINE AND PULL LP3 CLEAMED LS GENERATOR RENTIAL GENERATOR RENTIAL CLEAMED AND REPARKED GUIDE RAILS GENERATOR RENTIAL CLEAMED AND REPARKED GUIDE RAILS GENERATOR RENTIAL CLEAMED LAY GENERATOR RENTIAL CLEAMED LAY GENERATOR SENTIAL CLEAMED LAY GENERATOR SENTIAL CLEAMED LAY GENERATOR SENTIAL CLEAMED LS	\$4,011.77 \$8,023.40 \$5,473.65 \$1,014.00 \$9,270.77 \$8,023.40 \$2,750.00 \$4,217.95 \$1,457.55 \$1,770.14 \$6,050.84

LIFT STATION #2				
REPAIR DATE	DESCRIPTION	COST		
Apr-16 DEF	RAGGED PUMPS	\$1,392.91		
Mar-17 INS	TALLED NEW CABLE HOLDERS	\$1,073.97		
	ANED LIFT STATION	\$859.60		
	POWER/TRANSFER SWITCH GLITCH	\$1,463.09		
	ANED ATS AFTER HURRICANE	\$582.88		
Apr-18 PUL		\$715.18		
	PLACED LP3	\$12,164.02		
	ANED LIFT STATION	\$2,246.24		
	PLACED GENERATOR	\$37,950.00		
	PLACED LP2 IMPELLER	\$3,968.13		
	PLACED LP1 IMPELLER	\$3,982.48		
	PLACED LP 1 HANDLE	\$715.74		
	ANED LIFT STATION	\$2,020.88		
	L AND CLEAN LP1	\$563.98		
	DATE DIALER	\$537.73		
Oct-20 CLE	ANED LIFT STATION	\$1,573.39		
TOT	TAL .	\$71,810.22		

	LIFT STATION #3	
REPAIR DATE	DESCRIPTION	COST
Feb-15 Nov-15 Mar-16 Oct-16 May-17 Aug-17 Sep-17 Sep-17 Sep-17 Apr-18 Apr-18 Apr-18 Jun-19 Apr-19 May-18 Jan-19 Apr-19 May-18	INSTALLED SECURITY SYSTEM REPLACED CONTACTS ATS REPAIRED LPT REPAIRED LYT REPAIRED LYT REPAIRED LYT REPAIRED LYT STATION PULLED AND INSPECT LP3 PULLED AND INSPE	\$1,311.01 \$49422 \$3,357.62 \$373.63 \$603.15 \$500.05 \$100.03 \$10
	TOTAL	\$75,517.5·

	WATER LINE REPAIRS		Jan-18 8010 REBAWOOD - C	\$3,666.96
EPAIR DATE	ADDRESS	COST	Jan-18 ATASCA OAKS HYDRANT Jan-18 20015 LEGEND OAKS - C	\$605.33 \$3,448.57
Jan-15 8 Jan-15 4	627 PINES PLACE - C TASCOCITA TRACE;ATASCOCITA RD	\$4,328.75 \$1,863.59	Jan-18 8726 TIMBER VIEW - C Feb-18 8118 PINE GREEN - C Feb-18 8603 SUMMIT PINES - C	\$2,375.25 \$3,106.23 \$2,019.63
Feb-15 2	TASCOCITA TRACE;ATASCOCITA RD V LAKE HOUSTON;FM 1960 0350 ALLEGRO SHORES - I	\$1,736.47 \$1,148.67	Feb-18 8603 SUMMIT PINES - C Mar-18 8338 ATASCOCITA LAKE WAY - C Mar-18 8731 PINES PLACE - C	\$4,431.94 \$3,431.57
Mar-15 8	338 ATASCOCITA LAKE WAY - C 406 ATASCOCITA LAKE WAY - C 1222 ATASCOCITA PLACE - I	\$2,408.44 \$2,491.30 \$2,135.64	Apr-18 8214 SHOREGROVE - C Apr-18 20503 ATASCOCITA SHORES - C Apr-18 8019 REBAWOOD - C	\$8,804.99 \$6,436.23 \$2,935.94
Jun-15 K	1222 ATASCOCITA PLACE - I INE ECHO;PINE SHORES - C INGS RIVER;ATASCOCITA SHORES - I	\$2,135.64 \$4,643.85 \$2,467.00	Apr-18 8019 REBAWOOD - C Apr-18 8331 LAUREL LEAF - C Apr-18 19918 EIGHTEENTH FAIRWAY - C	\$2,935.94 \$1,522.39 \$1,130.34
lun-15 2	803 LAKE MIST - C 0422 PERRYOAK - C 203 MAGNOLIA GLEN - I	\$57,350.34 \$3,480.62 \$2,861.71	Apr-18 20419 SPOONWOOD - C Apr-18 7814 TWELTTH FAIRWAY - C May-18 8014 PINE CUP - C May-18 19520 PINEHURST TRAIL - C	\$3,145.69 \$4,227.35 \$3,541.21
Jun-15 P	203 MAGNOLIA GLEN - I 0315 ARROW COVE - C INE ECHO;PINE SHORES - I	\$2,861.71 \$3,915.68 \$3,967.68	May-18 ATASCA OAKS:FM 1960-C	\$6,334.31 \$3,150.28
Jul-15 C	0339 ATASCOCITA SHORES - C LEANED AND OPERATED VALVES	\$6,434.08 \$10,293.06 \$1,263.00	May-18 20502 RIVERSIDE PINES - I Jun-18 20007 PINEHURST BEND - I Jun-18 8211 LAKE SHORE VILLA - I	\$1,923.14 \$2,164.48 \$1,868.61
Aug-15 8	9611 PINE CLUSTER - C 903 DEATON - C 003 HURST FOREST - C	\$1,263.90 \$2,727.43 \$993.98	Jun-18 8211 LAKE SHORE VILLA - I Jun-18 8710 FM 1960 Jun-18 20263 ATASCOCITA SHORES - I	\$1,868.61 \$4,686.21 \$1,517.70
Aug-15 1	9711 HURSTWOOD - C 0510 SUNNY SHORES - C 0206 ATASCOCITA LAKE 334 BUNKER BEND - C	\$993.98 \$3,199.05	Jun-18 8735 PINES PLACE - I Jun-18 8734 PINES PLACE - C	\$1,389.46 \$2,538.19 \$778.31
		\$1,366.75 \$7,911.10 \$1,788.86	Jun-18 8750 FM 1960 E Aug-18 20019 SWEETGUM FOREST - I Jul-18 8739 PINES PLACE - C	\$3,458.34 \$7,779.47
Aug-15 8 Oct-15 2	315 SHORE GROVE - C 0543 ATASCOCITA SHORES - C	\$514.21 \$3,394.63	Aug-18 8731 PINES PLACE - C Aug-18 20228 SUNNY SHORES - C	\$2,620.43 \$4,672.74
Oct-15 6 Oct-15 2 Sep-15 2	802 HURST FOREST - C 315 SHORE GROVE - C 0543 ATASCOCITA SHORES - C 723 PINES PLACE - C 0506 ATASCOCITA SHORES - C 0310 SPOONWOOD - C	\$3,747.85 \$3,661.83 \$11,368.97 \$1,182.14	Jul-18 8739 PINES PLACE - C Aug-18 8731 PINES PLACE - C Aug-18 20228 SUNNY SHORES - C Aug-18 20207 ATASCOCITA SHORES - C Aug-18 7806 PINE GREEN - C Aug-18 ATASCOCITA SHORES Aug-18 ATASCOCITA SHORES	\$1,502.12 \$2,125.90 \$12,704.48
Sep-15 / Oct-15 7	710 HURST FOREST - C	\$4,325,73		\$2,266.60 \$2,579.92
Oct-15 1 Oct-15 8	906 SHOREVIEW - I 9607 AUTUMN CREEK - C 331 LAUREL LEAF - C	\$1,691.54 \$2,661.06 \$3,068.52	Aug-18 20015 LEGEN DAKS - C Sep-18 2027 ACAPULCO COVE - C Sep-18 8022 AMBER COVE - C Sep-18 8615 SUMMIT PINES - C Oct-18 8519 REBAIVOOD - C	\$4,867.77 \$4,297.22 \$756.73
Oct-15 1 Oct-15 6	9523 AUTUMN CREEK - C 300 FM 1960	\$5,227.53 \$5,442.06		\$4,589.81 \$5,149.74
Oct-15 2 Oct-15 1 Oct-15 7	0319 ATASCOCITA SHORES 9606 HURSTWOOD - C 807 BEAVER LAKE - C	\$9,045.70 \$2,863.62 \$6,303.04	Oct-18 20320 ATSCOCITA SHORES - C Sep-18 8203 AMBER COVE - C Jan-19 20323 ALLEGRO SHORES - C	\$5,654.12 \$3,281.84 \$1,426.55
		\$1,034.92 \$1,171.50	Jan-19 8954 SHIREVIEW - C	\$3,133.26 \$4,308.30
Oct-15 8 Oct-15 1 Nov-15 2	218 AMBER COVE - C 022 TWELFTH FAIRWAY - C 9703 SWEET FOREST - C 0407 SUNNY SHORES - C	\$12,269.95 \$1,919.39 \$2,556.33	Jan-19 20526 PERRYOAK - C Jan-19 20014 EITHGEENTH FAIRWAY - C Jan-19 20515 RIVERSIDE PINES - C Dec-18 18918 TOWN CENTER - C	\$4,679.65 \$2,197.77 \$8,337.57
Nov-15 1 Nov-15 2	9515 GAMBLE OAK - C 0006 LEGEND OAK - C	\$1,568.42 \$4,049.35	Feb-19 8523 ATSCOCITA LAKE - I	\$2,681.76 \$4.981.66
Nov-15 2 Dec-15 2 Nov-15 2	0339 ALLEGRO SHORES - C 0411 PERRYOAK - I 0115 MAGNOLIA BEND - C	\$4,935.76 \$1,902.17 \$1,644.72	Feb-19 6909 ATASCOCITA RD - I Mar-19 8510 PINES PLACE - C Mar-19 19511 SHOREVIEW - I Mar-19 18915 ATASCA OAKS - C	\$2,932.66 \$2,347.55 \$767.27
Jan-16 8 Nov-15 2	218 AMBER COVE - I 0014 EIGHTEENTH FAIRWAY - I	\$1,903.00 \$6,256.40	Mar-19 7806 BEAVER LAKE - C Mar-19 8247 MAGNOLIA GLEN - I	\$3,399.42 \$1,271.55
Jan-16 8	0115 ATASCOCITA SHORES - I 007 SEVENTEENTH GREEN - C	\$4,903.00 \$2,936.31	Apr-19 8343 ATASCOCITA LAKE WAY - I Apr-19 KINGS PARKWAY;FM 1960	\$5,779.41 \$4,448.37
Aug-15 2	9511 SWEETGUM FOREST - C 602 PINE SHORES - I 0015 PINEHURST BEND - I	\$2,225.98 \$2,102.09 \$556.01	May-19 8303 ACAPULCO COVE - I May-19 8346 ATASCOCITA LAKE WAY - C May-19 DISTRICT AREA - METER TESTING Jun-19 7711 PINE CUP - C	\$2,789.52 \$4,363.14 \$12,111.00
Fab.16 8	230 MAGNOLIA GLEN - C	\$1,959.73 \$6,046.17		\$3,314.00 \$8,023.69
. ер-16 8 Nov-15 2 Jan-16 8	0510 RIVERSIDE PINES - C 003 HURST FOREST - C 0010 EIGHTEENTH FAIRWAY - I 014 PINE CUP - I 0315A SUNNY SHORES - C 200 EM 410E FAST C	\$4,834.19 \$3,280.48 \$2,097.78	Jun-19 20007 EIGHTEENTH FAIRWAY - I Jun-19 7211 ATASCOCITA ROAD - I Jun-19 6603 ATASCOCITA ROAD - I	\$2,741.94 \$676.47 \$1,401.13
Mar-16 2 Dec-15 8	0315A SUNNY SHORES - C 300 FM 1960 EAST - C	\$3,048.30 \$2,444.82	Jun-19 8307 LAUREL LEAF - I Jul-19 7525 FM 1960 - I	\$2,899.79 \$2,832.29
Apr-16 1	300 FM 1960 EAST - C 9619 GAMBLE OAK - C 202 SHOREGROVE - C 9726 SWEET FOREST - I	\$3,442.58 \$1,601.23 \$940.57	Jul-19 8419 PINE SHORES - C Jul-19 KINGS PARKWAY FV - C Aug-19 8502 FM 1960 - C	\$5,084.61 \$2,641.50 \$3,212.52
May-16 8 May-16 A	322 SHOREGROVE - I TASCA OAKS FV - C	\$716.40 \$2,986.82	Aug-19 8300 FM 1960 - C	\$1,322.76 \$10,641.36
May-16 2 Mar-16 2 May-16 2	0323 ATASCOCITA SHORES - C 0003 PINEHURST PLACE - C 1222 ATASCOCITA PINES - C	\$3,146.90 \$8,421.19 \$1,603.25	Aug-19 8514 PINES PLACE - C Aug-19 20111 EIGHTEENTH FAIRWAY - I Aug-19 8300 FM 1960 - I	\$4,298.80 \$1,941.12 \$3,996.45
Jun-16 8 Jul-16 8	202 ARROW COVE - C 015 SEVENTEENTH GREEN - C	\$5,925.15 \$2,039.37	Sep-19 8603 PINES PLACE - C Oct-19 19703 SWEETGUM FOREST - I	\$5,173.78 \$1,468.25
Jul-16 1	9623 AUTUMN CREEK - C 722 SUMMIT PINES - I 9511 NEHOC - I	\$7,138.91 \$664.23 \$1,042.55	Oct-19 20403 WOODSONG - I Oct-19 8026 TWEFLTH FAIRWAY - C Oct-19 20700 ATASCOCITA SHORES - I	\$1,072.41 \$4,164.82 \$1,115.54
Jul-16 7 May-16 7	807 CHERRY PLACE CT - I 815 LAKE MIST COURT - I	\$2,037.52 \$6,193.83	Oct-19 SUNNY SHORES - C	\$2,476.59 \$1,947.71
Jul-16 1 Aug-16 2 Aug-16 7	9507 AUTUMN CREEK - C 0347 ACAPULCO COVE - C 707 PINE CUP - I	\$2,703.02 \$3,782.50 \$1,962.85	Oct-19 20230 ATASCOCITA LAKE - C Oct-19 19619 PINE CLUSTER - C Oct-19 PINE ECHO - C Oct-19 PINES PLACE - C	\$3,702.60 \$2,893.00 \$27,052.51
Sep-16 8 Sep-16 8	906 SHOREVIEW - I 319 SHOREVIEW - I	\$2,270.74 \$1,115.74	Nov. 10 7011 EM 1060 C	\$8,828.37 \$3,246.32
Sep-16 8 Oct-16 1	523 PINES PLACE - C 9619 AUTUMN CREEK - I 115 PINE GREEN - C	\$3,078.73 \$1,015.41 \$1,997.90	Dec-19 20268 IVY POINT - C Dec-19 20128 SUNNY SHORES - C Dec-19 19514 SANDY SHORE - C Dec-19 20914 ATASCOCITA POINT - C	\$4,088.15 \$3,340.57 \$4,932.70
Oct-16 2	0103 MAGNOLIA BEND - C	\$3,567.03 \$2,416.66	Jan-20 8423 ATSCOCITA LAKE WAY - C Jan-20 20415 WOODSONG - I	\$3,494.87 \$2,375.39
Nov-16 8 Nov-16 2 Oct-16 6	322 SHOREGROVE - I 122 TWELFTH FAIRWAY - C 0018 PINEHURST PLACE - C 728 ATASCOCITA PAGAD - C	\$2,382.16 \$969.47 \$3,655.78	Jan-20 8318 BUNKER BEND - C Jan-20 8727 PINES PLACE - C Jan-20 7503 KINGS RIVER - C	\$3,834.88 \$5,074.19 \$3,475.19
Nov-16 8 Nov-16 1	725 ATASCOCITA ROAD - C 010 TWELFTH FAIRWAY - C 9918 SWEETGUM FOREST - C	\$3,400.30 \$2,748.21	Jan-20 7702 PINEHURST SHADOW - C Mar-20 8247 MAGNOLIA GLEN - i	\$5,211.67 \$1,407.81
Nov-16 2 Nov-16 6	0015 MAGNOLIA BEND - I 626 FM 1960 EAST - C 111 PINE GREEN - C	\$1,653.26 \$3,515.75 \$2,094.02	Feb-20 20514 PERRYOAK - I Feb-20 8015 SEVENTEENTH GREEN - C Feb-20 19503 ATASCOCITA SHORES - I	\$1,228.68 \$8,899.16 \$3,740.17
Dec-16 7 Dec-16 2	910 SEVENTEENTH GREEN - C 0331 ACAPULCO COVE - C	\$4,720.61 \$4,653.77	Mar-20 19907 PINEHURST TRAIL - I Mar-20 20220 ATASCOCITA SHORES - C	\$4,387.88 \$2,887.00
Dec-16 2 Jan-17 7	0342 ALLEGRO SHORES - C 514 PINEHURST TRAIL - C 406 ATASCOCITA LAKE WAY - C	\$4,723.76 \$2,468.99 \$2,094.11	Mar-20 8503 PINES PLACE - c Feb-20 20226 ATASCOCITS SHORES - C Apr-20 20507 FOREST STREAM - I	\$3,289.96 \$1,131.41 \$1,533.44
Dec-16 7 Feb-17 2	501 FM 1960 EAST - C 0006 LUCIA - I	\$23,597.73 \$2,046.02	Apr-20 19623 HURSTWOOD - I Apr-20 8114 PINE GREEN - c	\$1,207.69 \$3,466.05
Jan-17 2 Feb-17 8	0266 IVY POINT - C 102 TWELFTH FAIRWAY - C 319 LAUREL LEAF - C	\$2,705.39 \$735.54 \$4,390.59	Apr-20 8502 PINES PLACE - I May-20 7811 TAMARRON COURT - C	\$1,961.91 \$8,874.93
Mar-17 2 Mar-17 8	0010 FAWN HOLLOW - C 739 PINES PLACE - C	\$4,390.59 \$2,341.45 \$6,007.08	May-20 19510 SWEETGUM FOREST - C May-20 20410 PERRYOAK - I May-20 8707 PINES PLACE - I	\$3,317.36 \$1,679.26 \$2,152.24
Apr-17 1 Apr-17 1	9926 EIGHTEENTH FAIRWAY - I 9510 SUNCOVE -C	\$2,120.55 \$2,603.08	May-20 20119 ATASCOCITA SHORES - I May-18 1 NOBLE RUN - I	\$3,768.73 \$513.83
May-17 2 May-17 8	619 PINES PLACE - C 0335 ACAPULCO COVE - I 323 LAUREL LEAF - C	\$2,353.85 \$2,286.13 \$3,258.79	May-20 8407 PINE SHORES - C May-20 20080 SUNNY SHORES - C Jun-20 7821 FM 1960 E - C	\$1,706.43 \$3,083.68 \$1,207.69
May-17 7 Jun-17 8	815 MAGNOLIA COVE CT 750 FM 1960 E	\$2,803.37 \$913.13	Jul-20 20246 ATASCOCITA LAKE - C Aug-20 19710 SWEET FOREST - I	\$3,052.98 \$3,219.16
Jun-17 2	811 PINE SHORES DR 0411 SPOONWOOD DR 735 PINES PLACE DR - C	\$768.65 \$2,153.64 \$3,545.23	Jui-20 20406 DAWN MIST - I Aug-20 21102 ATASCOCITA PINES - C Aug-20 20510 RIVERSIDE PINES - C	\$1,600.83 \$3,048.76 \$2,261.27
Jun-17 7 Jul-17 2	411 FM 1960 E 0323 SUNNY SHORES - I	\$1,692.04 \$1,118.25	Aug-20 8007 TWELFTH FAIRWAY - C Aug-20 19298 W LAKE HOUSTON - I	\$3,812.63 \$3,330.53
Jul-17 R	EPAIRED 7 COMMERCIAL METERS EPAIRED 5 COMMERCIAL METERS IATERIALS FOR 16 VALVES	\$2,794.00 \$577.50 \$17,811.55	Aug-20 20510 PERRYOAK - C Sep-20 20338 ATASCOCITA SHORES - C Sep-20 FM 1960	\$6,813.24 \$9,314.38 \$5,203.91
Jul-17 IN Jul-17 7	NSTALLED INTERCONNECT VALVE 915 DEATON - I	\$11,438.22 \$999.10	Sep-20 20518 FOREST STREAM - C Sep-20 8338 BUNKER BEND - I	\$9,852.50 \$2,255.06
Aug-17 2 Sep-17 8	018 PINE CUP DR 0310 Arrow Cove Dr 323 REBAWOOD - C	\$955.98 \$1,036.75 \$10,216.71	Oct-20 19818 SWEETGUM FOREST - C Oct-20 8003 SEVENTEENTH GREEN - C Oct-20 8002 TWELFTH FAIRWAY - I	\$4,106.4 \$4,457.9 \$2,493.6
Sep-17 8 Sep-17 7	026 SEVENTEENTH GREEN - I 807 CHERRY PLACE CT - C	\$2,266.92 \$9,872.10	Oct-20 8300 FM 1960 - C Oct-20 FM 1960	\$2,290.03 \$18,984.33
Oct-17 8 Oct-17 8	930 SHORE VIEW - C 723 PINES PLACE - C 030 TWELFTH FAIRWAY - C	\$1,493.69 \$2,539.85 \$3,143.95	Nov-20 8311 ATASCOCITA LAKE - I Dec-20 20319 SPOONDWOOD - I Jan-21 20110 ATASCOCITA LAKE - I	\$3,494.13 \$2,915.18 \$2,994.38
Oct-17 2 Oct-17 1	0422 WOODSONG - C 9611 PINE ECHO - C	\$1,668.37 \$7,316.28	Feb-21 18918 TOWN CENTER - C Feb-21 8722 TIMBER VIEW - C	\$1,893.55 \$4,492.50
Oct-17 2 Jul-17 8	0510 PERRYOAK - C 300 FM 1960 METER 610 TIMBER VIEW - C	\$1,507.52 \$9,362.10 \$2,079.00	Feb-21 8019 SEVENTEENTH GREEN - C Feb-21 7806 MAGNOLIA COVE - I Mar-21 7625 FM 1960 E - C	\$5,775.22 \$1,442.50 \$14,305.99
Oct-17 8 Nov-17 2	410 BUNKER BEND - C 0430 PERRYOAK-C	\$2,578.62 \$8,210.09	Mar-21 8411 FM 1960 - C Mar-21 7710 LAGO VISTA - I	\$1,155.64 \$3,425.63
Dec-17 K Dec-17 A Dec-17 ^	INGS PARKWAY - HYDRANT - TASCA OAKS - HYDRANT TASCA OAKS/KINGS PARKWAY - HYDR <i>I</i>	\$2,139.33 \$748.31 \$3,731.55	Mar-21 8215 AMBER COVE - C Mar-21 19240 W LAKE HOUSTON	\$4,616.04 \$2,836.16 \$6,558.36
	423 REBAWOOD - C 0419 ATASCOCITA SHORES	\$4,573.32 \$2,359.29	Apr-21 FM 1960 Apr-21 19211 W LAKE HOUSTON	\$15,726.20 \$10,233.30
			Apr21 FM 1960 Apr21 FM 1960 May-21 19211 W LAKE HOUSTON May-21 7501 FM 1960 May-21 7417 FM 1960 May-21 7311 LAKE MIST - C	\$4,346.7 \$1,704.5 \$24,526.5
			May-21 7417 FM 1960	\$1,112.55 \$1,237.82 \$2,598.11
			Jur-21 FM 1960 Jul-21 20307 SUNNY SHORES - I Jul-21 7126 FM 1960 Jur-21 FM 1960 - 2585563 Jul-21 8602 FM 1960	\$2,840.91 \$1,266.7 \$1,193.91
			Jul-21 7711 LAGO VISTA - C Jul-21 6300 KINGS PARKWAY	\$3,852.20 \$1,430.00
			Jun-21 FM 1960 - BURGER KING Jun-21 FM 1960 - PANDA EXPRESS Jun-21 FM 1960 - MCDONALDS	\$4,963.4 \$2,648.9 \$3,291.9
			Jul-21 FM 1960 - 2594541 Aug-21 20214 ATASCOCITA LAKE - I Aug-21 6924 FM 1960 C	\$21,794.23 \$3,337.85
			Aug-21 6721 FM 1960 - C Jul-21 6300 FM 1960 - C	\$5,161.89 \$3,075.50 \$1,148.50
			Aug-21 8727 FM 1960 - C Sep-21 7130 FM 1960 - C Oct-21 19300 W LAKE HOUSTON - C	\$1,867.67 \$1,019.78 \$5,678.55
			OUTER 19500 WE DAKE HOUSTON - C	ap,678.55
-	OTAL	\$384,808.40	GRAND TOTAL	\$1,548,431.2
T	VIAL	\$304,8U8.40	GRAND I UTAL	a1,548,431.27

# HARRIS COUNTY MUNICIPAL UTILITY DISTRICT NO. 132 HISTORICAL MAJOR MAINTENANCE SUMMARY Expenses \$2000 and Over Oct-21

WATER PLANT #1			
REPAIR			
DATE	DESCRIPTION	COST	
Jun-15 REPLA	CED MERCOID SWITCH	\$975.87	
Jul-15 REPLA	CED AIR LINE	\$600.49	
Jun-15 INSTAL	LED WELL LOANER MOTOR	\$1,320.23	
Nov-15 REPAIR	RED WELL 1	\$53,468,64	
Jun-16 REPLA	CED 12" CHECK VALVE	\$3,424.14	
Sep-16 CLEAN	GST 1	\$15,892.56	
Sep-16 REPAIR	RED ATS	\$4,949.32	
Aug-17 CLEAN	ED THE GST	\$4,770.49	
Sep-17 CLEAN	ED GST AND HPT	\$6,234.49	
Aug-17 REPLA	CED BP CONTACTS & WP2	\$6,923.54	
Sep-17 REPLA	CED WELL MOTOR	\$42,445.70	
	ED GST 1, HPT 1 AND 3	\$3,054.39	
Jun-18 CLEAN		\$5,101.70	
Aug-18 REPLA	CED AIR COMPRESSOR BELT	\$2,257.20	
Dec-18 REPLA	CED SOFT START	\$10,621.02	
Jan-19 REPAIR	RED WELL MOTOR	\$29,801.20	
Jan-19 REPAIR	RED WELL MOTOR	\$29,801.20	
Jun-19 REPLA	CED BLEACH PUMP	\$2,400.00	
Jul-19 INSTAL	LED BACKUP BLEACH PUMP	\$2,400.00	
Aug-19 REPLA	CED SOIL FROM BLEACH LEAK	\$2,453.95	
Oct-19 CALIBR	ATE PLC	\$2,878.74	
May-20 REPAIR	R BP 4	\$17,385.50	
May-20 REPAIR	R GENERATOR EXHAUST	\$3,755.30	
Jan-21 GENER	ATOR RENTAL	\$9,026.56	
TOTAL		\$261,942.23	

	MATER DI ANT "C	
	WATER PLANT #2	
REPAIR		
DATE	DESCRIPTION	COST
	DEDI 4050 DOCCTED DUMB & DDE 4150	<b>A</b> = 0== 0.1
	REPLACED BOOSTER PUMP 2 BREAKER	
	REPLACED WELL MOTOR	\$32,302.60
	REPAIRED WELL METER	\$4,364.80
	REPAIRED BOOSTER PUMP MOTOR 1	\$4,199.53
	REPLACED GENERATOR TRANSFER SWITCH	+·-,
	REPAIRED BP MOTOR 3	\$5,696.21
	REINSTALLED BP MOTOR 1	\$3,631.57
	VACTORED AND CLEANED GST	\$3,995.07
	PUCHASED CONTROL TRANSFORMER	
	REPLACED BOOSTER PUMP 3 STARTER	\$4,232.10
	REPLACED BP MOTOR 1	\$5,992.59
	REPAIR BP2	\$5,041.69
	REPLACED 12" GATE VALVE	\$3,749.19
	PURCHASED AIR RELEASE VALVE	\$2,490.40
	GLEANED GST 2	\$4,950.00
	REPLACED BLEACH PUMP	\$2,400.00
	INSTALLED BACKUP BLEACH PUMP	\$2,400.00
	REPAIR AIR RELEASE VALVE	\$3,462.13
	INSTALL SURGE PROTECTION	\$2,964.07
Mar-20	REPLACED GST LEVEL GAUGE	\$3,365.61
Sep-21	REPLACED GATE VALVE BOLTS BP2	\$2,066.60
	TOTAL	\$117,739.78

LIFT STATION #1			
DATE	DESCRIPTION	COST	
Apr-16 DERAGO	ED LIFT PUMPS	\$2,080.85	
Jul-16 CLEANE	D LIFT STATION	\$28,429.56	
Jun-16 PURCHA	SE LIFT PUMPS	\$85,987.55	
	ED BREAKERS AND OVERLOADS	\$6,292.44	
	D LIFT STATION AFTER HURRICANE	\$9,682.83	
Sep-17 REPLAC		\$2,133.56	
Oct-18 CLEANE	D LIFT STATION	\$5,459.65	
Oct-18 INSTALL	ED CONTROL PANEL EXHAUST FAN	\$2,303.94	
Nov-18 REPAIRE	D RAILS	\$2,661.12	
Nov-18 INSTALL	ED SOFT START	\$2,792.44	
Jan-19 REPAIRE	D LIFT PUMP 2	\$17,500.57	
Apr-19 REPAIRE	D LP 1	\$18,168.47	
May-19 CLEANE	D GREASE FROM LIFT STATION	\$25,808.13	
Aug-19 REMOVE	RAGS FROM LP3	\$1,278.65	
Aug-19 CLEANE	D GREASE FROM LIFT STATION	\$13,191.49	
Aug-19 REPLAC	ED LP3 CONTACTS	\$1,722.82	
Dec-19 REPAIRE	D LP2 CHECK VALVE	\$2,761.35	
	NAL LS CLEANING	\$6,068.09	
	SED/INSTALLED MIXERS	\$22,241.95	
Aug-20 REPAIRE		\$24,109.38	
	ED RENTAL GENERATOR	\$10,441.80	
Nov-20 CLEANE	DLS	\$8,764.38	
Jan-21 CLEANE		\$10,369.09	
Apr-21 GENERA		\$15,552.90	
May-21 GENERA		\$8,023.40	
Jun-21 GENERA		\$3,285.34	
Mar-21 GENERA		\$8,023.40	
	ED NEW VFD LP 3	\$5,473.63	
Jul-21 CLEANE		\$9,270.77	
Aug-21 GENERA		\$8,023.40	
	D AND REPAIRED GUIDE RAILS	\$2,750.00	
Sep-21 GENERA		\$4,217.95	
Sep-21 CLEANE		\$6,050.84	
Oct-21 REPLAC	ED CHECK VALVE 1	\$5,678.55 \$337,111.75	

REPAIR	LIFT STATION #2	
DATE	DESCRIPTION	COST
Apr-18 REPLACED ATS		\$5,081.63
Jun-18 REPLACED LP3		\$12,164.02
Jun-18 CLEANED LIFT STATION		\$2,246.24
Sep-18 REPLACED GENERATOR		\$37,950.00
May-19 CLEANED LIFT STATION		\$2,020.88
TOTAL		\$57,441.89

	LIFT STATION #3	
REPAIR		
DATE	DESCRIPTION	COST
Nov-15 REPA		\$5,357.65
Apr-18 REPLA		\$5,081.63
	ACED GENERATOR	\$37,950.00
Jan-19 REPLA	ACED FLOODED EQUIPMENT	\$8,500.00
TOTAL	L	\$56,889.28

	WATER LINE REPAIRS		Jan-18 80
REPAIR DATE	ADDRESS	соѕт	Jan-18 20 Feb-18 81
Jan-15 8	8627 PINES PLACE - C	\$4,328.75	Feb-18 86 Jan-18 87
	21222 ATASCOCITA PLACE - I PINE ECHO:PINE SHORES - C	\$2,135.64 \$4,643.85	Mar-18 83 Apr-18 82
Jun-15 h	KINGS RIVER;ATASCOCITA SHORES - I	\$2,467.00	Apr-18 80
	7803 LAKE MIST - C 20422 PERRYOAK - C	\$57,350.34 \$3,480.62	Apr-18 20 Apr-18 78
Jun-15 8	3203 MAGNOLIA GLEN - I	\$2,861.71	May-18 80
	20315 ARROW COVE - C PINE ECHO;PINE SHORES - I	\$3,915.68 \$3,967.68	May-18 19 May-18 A
Jul-15 2	20339 ATASCOCITA SHORES - C	\$6,434.08	Mar-18 87
	CLEANED AND OPERATED VALVES 3406 ATASCOCITA LAKE WAY - C	\$10,293.06 \$2,491.30	Jun-18 20 Jun-18 87
Sep-15 7	7903 DEATON - C 7710 HURST FOREST - C	\$2,727.43	Apr-18 20
Oct-15 2	20510 SUNNY SHORES - C	\$4,325.73 \$3,199.05	Aug-18 20 Jul-18 87
	20206 ATASCOCITA LAKE 3334 BUNKER BEND - C	\$1,366.75 \$7,911.10	Aug-18 20 Aug-18 78
Oct-15 2	20543 ATASCOCITA SHORES - C	\$3,394.63	Aug-18 A
	8723 PINES PLACE - C 20506 ATASCOCITA SHORES - C	\$3,747.85 \$3,661.83	Aug-18 83 Aug-18 20
Sep-15 2	20310 SPOONWOOD - C	\$11,368.97	Sep-18 82
	3331 LAUREL LEAF - C 3300 FM 1960 EAST	\$3,068.52 \$5,442.06	Sep-18 20 Sep-18 82
	20319 ATASCOCITA SHORES 3022 TWELFTH FAIRWAY - C	\$9,045.70 \$12,269.95	Oct-18 85 Oct-18 20
Nov-15 2	20407 SUNNY SHORES - C	\$2,556.33	Oct-18 20
	19523 AUTUMN CREEK - C 19607 AUTUMN CREEK - C	\$5,227.53 \$2,661.06	Jan-19 89 Jan-19 20
Nov-15 2	20006 LEGEND OAK - C	\$4,049.35	Jan-19 20
	20339 ALLEGRO SHORES - C 20014 EIGHTEENTH FAIRWAY - I	\$4,935.76 \$6,256.40	Dec-18 18 Mar-19 19
	20115 ATASCOCITA SHORES - I 3007 SEVENTEENTH GREEN - I	\$4,903.00 \$2,083.81	Mar-19 78 Jan-19 20
	8602 PINE SHORES - I	\$2,102.09	Mar-19 85
	20510 RIVERSIDE PINES - C 3003 HURST FOREST - C	\$6,046.17 \$4,834.19	Apr-19 83 Apr-19 KI
Nov-15 2	20010 EIGHTEENTH FAIRWAY - I	\$3,280.48	May-19 83
	19511 SWEETGUM FOREST - C 3014 PINE CUP - I	\$2,225.98 \$2,097.78	May-19 83 May-19 DI
Dec-15 8	3300 FM 1960 EAST - C	\$2,444.82	Jun-19 77
	8007 SEVENTEENTH GREEN - C 19619 GAMBLE OAK - C	\$2,936.31 \$3,442.58	Jun-19 80 Jun-19 20
	20315A SUNNY SHORES - C ATASCA OAKS FV - C	\$3,048.30 \$2,986.82	Jun-19 83 Jul-19 75
May-16 2	20323 ATASCOCITA SHORES - C	\$3,146.90	Jul-19 84
	20003 PINEHURST PLACE - C 3202 ARROW COVE - C	\$8,421.19 \$5,925.15	Jul-19 KI Aug-19 87
Jul-16 7	7807 CHERRY PLACE CT - I	\$2,037.52	Sep-19 86
	7815 LAKE MIST COURT - I 8015 SEVENTEENTH GREEN - C	\$6,193.83 \$2,039.37	Aug-19 85 Oct-19 80
	19623 AUTUMN CREEK - C 19507 AUTUMN CREEK - C	\$7,138.91 \$2,703.03	Oct-19 St
Oct-16 2	20347 ACAPULCO COVE - C	\$2,703.02 \$3,782.50	Oct-19 PI Oct-19 PI
	8523 PINES PLACE - C 20103 MAGNOLIA BEND - C	\$3,078.73 \$3,567.03	Nov-19 70 Dec-19 19
Oct-16 6	6725 ATASCOCITA ROAD - C	\$3,655.78	Dec-19 20
	8010 TWELFTH FAIRWAY - C 8111 PINE GREEN - C	\$3,400.30 \$2,094.02	Dec-19 20 Jan-20 84
	19918 SWEETGUM FOREST - C	\$2,748.21	Jan-20 20
	6626 FM 1960 EAST - C 7910 SEVENTEENTH GREEN - C	\$3,515.75 \$4,720.61	Jan-20 87 Jan-20 75
	20331 ACAPULCO COVE - C 20342 ALLEGRO SHORES - C	\$4,653.77 \$4,723.76	Jan-20 77 Feb-20 80
Dec-16 7	7501 FM 1960 EAST - C	\$23,597.73	Feb-20 19
	20006 LUCIA - I 3319 LAUREL LEAF - C	\$2,046.02 \$4,390.59	Jan-20 83 Dec-19 20
Jan-17 2	20266 IVY POINT - C	\$2,705.39	Jan-20 87
	20010 FAWN HOLLOW - C 3739 PINES PLACE - C	\$2,341.45 \$6,007.08	Mar-20 20 Mar-20 85
	19510 SUNCOVE -C 20335 ACAPULCO COVE - I	\$2,603.08 \$2,286.13	Apr-20 81 May-20 78
	3323 LAUREL LEAF - C	\$3,258.79	May-20 19
	7815 Magnolia Cove Ct 3735 PINES PLACE DR - C	\$2,803.37 \$3,545.23	May-20 87 May-20 20
Jun-17 2	20411 Spoonwood Dr	\$2,153.64	May-20 20
	REPAIRED 7 COMMERCIAL METERS MATERIALS FOR 16 VALVES	\$2,794.00 \$17,811.55	Jul-20 20 Aug-20 19
Jul-17 I	NSTALLED INTERCONNECT VALVE	\$11,438.22	Aug-20 21
May-17 I	19611 PINE ECHO DR NSTALLED 16-INCH VALVE 7351 FM 1960	\$3,661.53 \$8,627.16	Aug-20 20 Aug-20 80
	NSTALLED 16-INCH INSTA-VALVE 72151 FM 1960 NSTALLED 2' IRR SHORT TAP AND METER	\$37,291.88 \$3,000.00	Aug-20 19 Aug-20 20
Sep-17 8	3323 REBAWOOD - C	\$10,216.71	Sep-20 20
	8026 SEVENTEENTH GREEN - I 7807 CHERRY PLACE CT - C	\$2,266.92 \$9,872.10	Sep-20 FI Sep-20 20
May-17 8	3619 PINES PLACE - C	\$2,353.85	Sep-20 83
	19611 PINE ECHO - C 3300 FM 1960 METER	\$7,316.28 \$9,362.10	Oct-20 19 Oct-20 80
	3610 TIMBER VIEW - C 3410 BUNKER BEND - C	\$2,079.00 \$2,578.62	Oct-20 80 Oct-20 83
Oct-17 8	3030 TWELFTH FAIRWAY - C	\$3,143.95	Oct-20 FI
	20430 PERRYOAK-C 3423 REBAWOOD - C	\$8,210.09 \$4,573.32	Nov-20 83 Dec-20 20
Oct-17 8	3723 PINES PLACE - C	\$2,539.85	Jan-21 20
Dec-17 2	20419 ATASCOCITA SHORES	\$2,359.29	Feb-21 87 Mar-21 76
			Mar-21 77 Mar-21 82
			Mar-21 19
			Apr-21 72 Apr-21 FI
			Feb-21 80
			May-21 19 May-21 75
			Jul-21 77 Aug-21 20
			Aug-21 69
			Aug-21 67 May-21 78
			Oct-21 19
	<u> </u>	\$530,799.31	ТС

8010 REBAWOOD - C 20015 LEGEND OAKS - C \$1,313.40 3118 PINE GREEN - C 3603 SUMMIT PINES - C \$3,106.23 \$2.019.63 3726 TIMBER VIEW - C 3338 ATASCOCITA LAKE WAY - C \$2,375.25 \$4,431.94 3214 SHOREGROVE - C \$8.804.99 3019 REBAWOOD - C 20419 SPOONWOOD - C 7814 TWELFTH FAIRWAY - C \$2,935.94 \$3,145.69 \$4 227 35 3014 PINE CUP - C 19520 PINEHURST TRAIL - C \$3,541.21 \$6,334.31 ATASCA OAKS;FM 1960-C \$3 150 28 3731 PINES PLACE - C 20007 PINEHURST BEND - I \$3,431.57 \$2,164.48 3710 FM 1960 20503 ATASCOCITA SHORES - C 20019 SWEETGUM FOREST - I \$4,686.21 \$6,436.23 \$3,458.34 3739 PINES PLACE - C 20228 SUNNY SHORES - C \$7,779.47 \$4,672.74 7806 PINE GREEN - C ATASCOCITA SHORES 3306 BUNKER BEND - C \$2,125,90 \$12,704.48 \$2,266.60 20015 LEGEN OAKS - C \$2,579.92 8222 AMBER COVE - C 20327 ACAPULCO COVE - C \$4,297.22 \$4,867.77 3203 AMBER COVE - C 3519 REBAWOOD - C 20330 ATASCOCITA SHORES - I \$3,181.84 \$4,589.81 \$5,149.74 20320 ATSCOCITA SHORES - C 3954 SHIREVIEW - C \$5,654.12 \$3,133,26 0526 PERRYOAK - C \$4,308,30 20014 EITHGEENTH FAIRWAY - C 18918 TOWN CENTER - C \$4,679.65 \$8,337.57 9511 SHOREVIEW - I \$2 347 55 7806 BEAVER LAKE - C 20515 RIVERSIDE PINES - C \$3,399.42 \$2,197.77 8510 PINES PLACE - C 8343 ATASCOCITA LAKE WAY - I KINGS PARKWAY;FM 1960 \$2,932,66 \$5,779.41 \$4,448.37 3303 ACAPULCO COVE - I 3346 ATASCOCITA LAKE WAY - C DISTRICT AREA - METER TESTING \$2,789.52 \$4,363.14 \$12,111,00 7711 PINE CUP -C 8019 SEVENTEENTH GREEN - C \$3,314.00 \$8,023.69 20007 EIGHTEENTH FAIRWAY - I \$2,741.94 3307 LAUREL LEAF - I 7525 FM 1960 - I \$2.832.29 323 FM 1300 - 1 3419 PINE SHORES - C KINGS PARKWAY FV - C \$5,084.61 \$2,641.50 \$10,641.36 3742 TIMBER VIEW - C B603 PINES PLACE - C B514 PINES PLACE - C \$5,173.78 \$4,298.80 3026 TWEFLTH FAIRWAY - C \$4,164,82 SUNNY SHORES - C PINE ECHO - C \$2,476.59 \$2.893.00 INES PLACE - C \$27,052,51 7011 FM 1960 - C 19514 SANDY SHORE - C \$8,828.37 \$3,340.57 20914 ATASCOCITA POINT - C 20123 SUNN Y SHORES - C 8423 ATSCOCITA LAKE WAY - C \$4,932,70 \$4,088.15 \$3,494.87 20415 WOODSONG - I B727 PINES PLACE - I 7503 KINGS RIVER - C \$2,375.39 \$4,031.01 \$3,475,19 7702 PINEHURST SHADOW - C 8015 SEVENTEENTH GREEN - C \$5,211.67 \$8,899.16 19503 ATASCOCITA SHORES - I 3318 BUNKER BEND - C 20266 IVY POINT - C \$3,740.17 \$3,246,32 8727 PINES PLACE - C 20220 ATASCOCITA SHORES - C 3503 PINES PLACE - c \$5,074.19 \$2,887.00 \$3,289,96 3114 PINE GREEN - c 7811 TAMARRON COURT - C \$3,466.05 \$8,874.93 9510 SWEETGUM FOREST - C \$3,317,36 3707 PINES PLACE - I 20119 ATASCOCITA SHORES - I \$2,152.24 \$3,768.72 20080 SUNNY SHORES - C 20246 ATASCOCITA LAKE - C \$3,083,68 \$3,052.98 9710 SWEET FOREST - I \$3,219,16 21102 ATASCOCITA PINES - C 20510 RIVERSIDE PINES - C 8007 TWELFTH FAIRWAY - C \$3,048,76 \$2,261.27 \$3,812,63 19298 W LAKE HOUSTON - I 20510 PERRYOAK - C 20338 ATASCOCITA SHORES - C \$3,330.52 \$6,813.24 \$9,314,38 FM 1960 20518 FOREST STREAM - C \$5,203.91 \$9,852.50 3338 BUNKER BEND - I 19818 SWEETGUM FOREST - C \$2,255.06 \$4,106.41 3003 SEVENTEENTH GREEN - C \$4,457,91 3002 TWELFTH FAIRWAY - I 3300 FM 1960 - C \$2,493.66 \$2,290.03 M 1960 \$18,984,35 3311 ATASCOCITA LAKE - I 20319 SPOONWOOD - I 20110 ATASCOCITA LAKE - I \$3,494.13 \$2,915.18 \$2,994.38 3722 TIMBER VIEW - C 7625 FM 1960 E - I \$4,492.50 \$3,101,73 710 LAGO VISTA - I \$3,425,63 3215 AMBER COVE - C \$4,616.04 9240 W LAKE HOUSTON \$2.836.16 214 FM 1960 \$6,558,36 FM 1960 B019 SEVENTEENTH GREEN - C \$15,726.20 \$5,775.22 9211 W LAKE HOUSTON \$10,233,38 7501 FM 1960 7711 LAGO VISTA - C \$4,346.71 \$3,852.26 20214 ATASCOCITA LAKE - I \$3,337,85 6924 FM 1960 C 6721 FM 1960 - C \$5,161.89 \$3,075.58 '811 LAKE MIST - C \$24.526.57 9300 W LAKE HOUSTON - C \$5,678.55 OTAL \$1,101,022.90

\$3,666.96

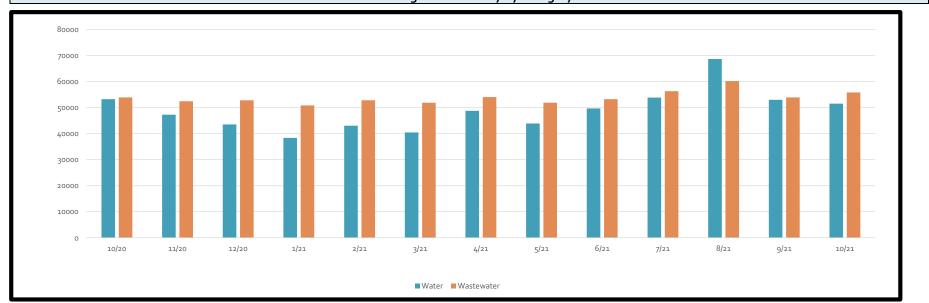
	SEWER LINE REPAIRS	
REPAIR		
DATE	ADDRESS	COST
Apr-15 19703	FAIRWAY ISLAND - C	\$2,860.0
	SWEETGUM FOREST - C	\$4,083.2
Jun-15 7803 L		\$3,085.0
Oct-15 GOLF	COURSE STORM LINE	\$9,459.6
	ALLEGRO SHORES - C	\$5,720.3
	PERRYOAK - C	\$3,025.0
Oct-15 8307 R	EBAWOOD - C	\$8,307.7
	MBER COVE - I	\$2,731.4
Dec-15 20014	EIGHTEENTH FAIRWAY - C	\$37,580.5
	EIGHTEENTH FAIRWAY - C	\$3,200.8
Jun-16 LIFT S		\$2,453.9
	HASED 18" CHECK VALVE	\$14,522.3
Jun-16 8307 R	EBAWOOD - I	\$3,090.5
Jul-16 7907 P	INE GREEN - I	\$2,223.1
Jul-16 GIS Su	rvey	\$5,780.0
Aug-16 GIS Su	rvey	\$7,760.0
Sep-16 GIS Su		\$2,760.0
	UNKER BEND - C	\$3,502.4
	SPOONWOOD - C	\$2,626.8
Feb-17 19706	FAIRWAY ISLAND - C	\$4,876.6
Mar-17 20303	SPOONWOOD - I	\$2,531.2
Feb-17 8314 B	UNKER BEND - C	\$2,750.0
Feb-17 20102	ATASCOCITA SHORES - C	\$2,750.0
May-17 20303	SPOONWOOD - C	\$2,026.2
Aug-17 21219	KINGS RIVER POINT	\$6,100.0
Aug-17 21219	KINGS RIVER POINT	\$4,535.5
Dec-17 8318 B	UNKER BEND	\$38,222.1
May-18 8731 P	INES PLACE	\$9,578.1
Aug-18 8743 P	INES PLACE	\$5,679.0
Jan-19 SUNN		\$7,579.1
	KINGS RIVER POINT	\$8,863.2
Jun-19 SUNN	SHORES;COUNTRY CLUB	\$59,876.3
Jun-19 COUN		\$6,291.9
Aug-18 TWELF	TH FAIRWAY;FAIRWAY ISLAND	\$4,988.5
Jul-19 DISTR	CT AREA - TV STORM LINES	\$3,834.3
Oct-19 8743 P	INES PLACE - SEWER MAIN	\$68,934.4
Nov-19 7927 F	M 1960 EAST - C	\$4,380.7
Oct-20 8338 B	UNKER BEND	\$2,735.1
Dec-20 8006 F	M 1960	\$3,698.9
Jan-21 8415 P	INES PLACE	\$4,245.4
Jan-21 20402	PERRY OAK - I	\$4,371.3
Mar-21 8730 T	IMBER VIEW - I	\$3,310.6
Mar-21 7625 F	M 1960 E - C	\$14,305.9



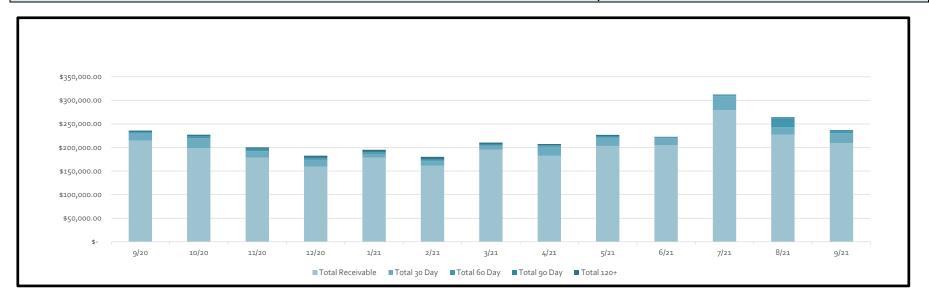
# **Billing Summary**

Description	Oct-20	Oct-21
Number of Accounts Billed	1931	1928
Avg Water Use for Accounts Billed in gallon	16,201	12,969
Total Billed	\$ 208,048	\$ 195,954
Total Aged Receivables	\$ 6,403	\$ 13,446
Total Receivables	\$ 214,451	\$ 209,400

# 12 Billing Month History by Category



# 12 Month Accounts Receivable and Collections Report



Date	Total Receivable	Total 30 Day	and the second s	)	Total 120+
9/20	\$ 214,451.10	\$ 16,301.68	\$ 2,094.87	\$ 1,081.55	\$ 2,124.34
10/20	\$ 198,506.68	\$ 21,431.04	\$ 3,173.50	\$ 1,185.43	\$ 2,693.59
11/20	\$ 178,479.40	\$ 13,591.84	\$ 3,645.01	\$ 1,621.40	\$ 2,940.67
12/20	\$ 159,072.11	\$ 14,742.33	\$ 2,917.17	\$ 2,216.63	\$ 3,496.98
1/21	\$ 178,362.15	\$ 7,863.54	\$ 3,628.70	\$ 1,448.96	\$ 3,886.01
2/21	\$ 161,052.36	\$ 9,511.84	\$ 2,541.39	\$ 2,078.68	\$ 5,178.28
3/21	\$ 195,018.61	\$ 8,321.57	\$ 1,640.85	\$ 1,751.48	\$ 3,551.58
4/21	\$ 182,130.84	\$ 19,828.14	\$ 1,834.91	\$ 671.60	\$ 2,966.88
5/21	\$ 203,480.29	\$ 17,338.39	\$ 2,454.91	\$ 1,234.54	\$ 2,261.96
6/21	\$ 204,555.19	\$ 15,069.71	\$ 1,673.91	\$ 634.49	\$ 803.40
7/21	\$ 279,055.98	\$ 29,947.72	\$ 1,240.82	\$ 703.37	\$ 1,293.96
8/21	\$ 227,040.36	\$ 16,192.74	\$ 19,280.12	\$ 531.45	\$ 1,401.04
9/21	\$ 209,399.57	\$ 21,150.49	\$ 3,748.33	\$ 1,637.04	\$ 945.19

Board Consideration to Write Off	\$0.00	
Board Consideration Collections	\$0.00	10/14/2021
Board Consideration Collections	\$0.00	9/14/2021
Delinquent Letters Mailed	85	10/11/2021
Delinquent Tags Hung	33	10/26/2021
Disconnects for Non Payment	6	11/2/2021



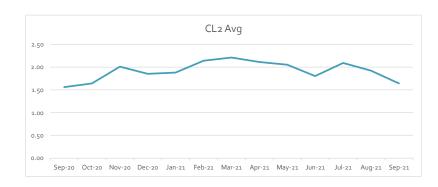
#### Water Production and Quality

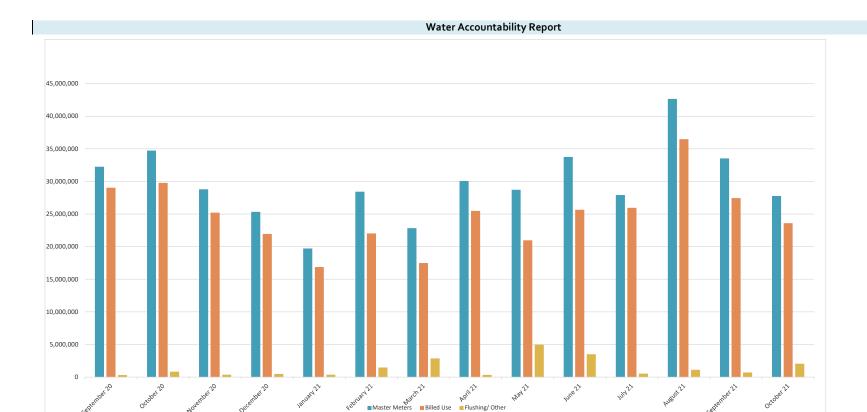
#### Water Quality Report - Disinfection Monitoring

**Current Annual Avg** 

1.92

Date	CL2 Avg
Sep-20	1.56
Oct-20	1.64
Nov-20	2.01
Dec-20	1.85
Jan-21	1.88
Feb-21	2.14
Mar-21	2.21
Apr-21	2.11
May-21	2.05
Jun-21	1.80
Jul-21	2.09
Aug-21	1.92
Sep-21	1.64





# Water Accountability Report Historical

Read Date	Number of Connections	Calendar Month Pumped	Master Meters	Billed Use	Flushing/ Other	Gal.s Loss (-)	Accounted For %	
9/25/20	1944	30,690,000	32,264,000	29,052,000	306,000	2,906,000	91%	
10/27/20	1945	33,821,000	34,748,000	29,778,000	829,200	4,140,800	88%	
11/25/20	1946	30,395,000	28,806,000	25,215,000	354,750	3,236,250	89%	
12/29/20	1945	23,429,000	25,328,000	21,950,000	472,500	2,905,500	89%	
1/27/21	1945	20,074,000	19,717,000	16,864,000	358,500	2,494,500	87%	
2/26/21	1945	28,426,000	28,424,000	22,027,000	1,460,500	4,936,500	83%	
3/26/21	1946	27,324,000	22,842,000	17,485,000	2,857,500	2,499,500	89%	*Sold 1,04
4/28/21	1947	29,032,000	30,081,000	25,480,000	324,600	4,276,400	86%	* 1,600,00
5/28/21	1947	31,582,000	28,727,000	20,964,000	4,975,275	2,787,725	90%	
6/29/21	1947	32,241,000	33,746,000	25,649,000	3,491,500	4,605,500	86%	temp
7/28/21	1947	31,582,000	27,910,000	25,946,000	531,200	1,432,800	95%	*2,000,00
8/30/21	1947	42,426,000	42,668,000	36,488,000	1,105,500	5,074,500	88%	
9/29/21	1945	34,140,000	33,531,000	27,458,000	688,225	5,384,775	84%	
10/27/21	1945	31,172,000	27,776,000	23,591,000	2,040,800	2,144,200	92%	
	9/25/20 10/27/20 11/25/20 12/29/20 1/27/21 2/26/21 3/26/21 4/28/21 5/28/21 6/29/21 7/28/21 8/30/21 9/29/21	9/25/20 1944 10/27/20 1945 11/25/20 1946 12/29/20 1945 1/27/21 1945 2/26/21 1945 3/26/21 1946 4/28/21 1947 5/28/21 1947 6/29/21 1947 7/28/21 1947 8/30/21 1947 9/29/21 1947	Read Date         Number of Connections         Pumped           9/25/20         1944         30,690,000           10/27/20         1945         33,821,000           11/25/20         1946         30,395,000           12/29/20         1945         23,429,000           1/27/21         1945         20,074,000           2/26/21         1945         28,426,000           3/26/21         1946         27,324,000           4/28/21         1947         29,032,000           5/28/21         1947         31,582,000           6/29/21         1947         32,241,000           7/28/21         1947         31,582,000           8/30/21         1947         42,426,000           9/29/21         1945         34,140,000	Read Date         Number of Connections         Pumped         Meters           9/25/20         1944         30,690,000         32,264,000           10/27/20         1945         33,821,000         34,748,000           11/25/20         1946         30,395,000         28,806,000           12/29/20         1945         23,429,000         25,328,000           1/27/21         1945         20,074,000         19,717,000           2/26/21         1945         28,426,000         28,424,000           3/26/21         1946         27,324,000         22,842,000           4/28/21         1947         29,032,000         30,081,000           5/28/21         1947         32,241,000         33,746,000           6/29/21         1947         32,241,000         27,910,000           8/30/21         1947         42,426,000         42,668,000           9/29/21         1945         34,140,000         33,531,000	Read Date         Number of Connections         Pumped         Meters         Billed Use           9/25/20         1944         30,690,000         32,264,000         29,052,000           10/27/20         1945         33,821,000         34,748,000         29,778,000           11/25/20         1946         30,395,000         28,806,000         25,215,000           12/29/20         1945         23,429,000         25,328,000         21,950,000           1/27/21         1945         20,074,000         19,717,000         16,864,000           2/26/21         1945         28,426,000         28,424,000         22,027,000           3/26/21         1946         27,324,000         22,842,000         17,485,000           4/28/21         1947         29,032,000         30,081,000         25,480,000           6/29/21         1947         31,582,000         28,727,000         20,964,000           6/29/21         1947         32,241,000         33,746,000         25,649,000           7/28/21         1947         31,582,000         27,910,000         25,946,000           8/30/21         1947         42,426,000         33,746,000         36,488,000           9/29/21         1945         34,140,000 </td <td>Read Date         Number of Connections         Pumped         Meters         Billed Use         Other           9/25/20         1944         30,690,000         32,264,000         29,052,000         306,000           10/27/20         1945         33,821,000         34,748,000         29,778,000         829,200           11/25/20         1946         30,395,000         28,806,000         25,215,000         354,750           12/29/20         1945         23,429,000         25,328,000         21,950,000         472,500           1/27/21         1945         20,074,000         19,717,000         16,864,000         358,500           2/26/21         1945         28,426,000         28,424,000         22,027,000         1,460,500           3/26/21         1946         27,324,000         22,842,000         17,485,000         28,857,500           4/28/21         1947         29,032,000         30,081,000         25,480,000         324,600           5/28/21         1947         31,582,000         28,727,000         20,964,000         4,975,275           6/29/21         1947         31,582,000         27,910,000         25,649,000         33,491,500           8/30/21         1947         42,426,000         4</td> <td>Read Date         Number of Connections         Pumped         Meters         Billed Use         Other         Gal.s Loss (-)           9/25/20         1944         30,690,000         32,264,000         29,052,000         306,000         2,906,000           10/27/20         1945         33,821,000         34,748,000         29,778,000         829,200         4,140,800           11/25/20         1946         30,395,000         28,806,000         25,215,000         354,750         3,236,250           12/29/20         1945         23,429,000         25,328,000         21,950,000         472,500         2,905,500           1/27/21         1945         20,074,000         19,717,000         16,864,000         358,500         2,494,500           2/26/21         1945         28,426,000         28,424,000         22,027,000         1,460,500         4,936,500           3/26/21         1946         27,324,000         22,842,000         17,485,000         2,857,500         2,499,500           4/28/21         1947         29,032,000         30,081,000         25,480,000         324,600         4,276,400           5/28/21         1947         31,582,000         28,727,000         20,964,000         4,975,275         2,787,725</td> <td>Read Date         Number of Connections         Pumped         Meters         Billed Use         Other         Gal.s Loss (-)         Accounted For %           9/25/20         1944         30,690,000         32,264,000         29,052,000         306,000         2,906,000         91%           10/27/20         1945         33,821,000         34,748,000         29,778,000         829,200         4,140,800         88%           11/25/20         1946         30,395,000         28,806,000         25,215,000         354,750         3,236,250         89%           12/29/20         1945         23,429,000         25,328,000         21,950,000         472,500         2,905,500         89%           1/27/21         1945         20,074,000         19,717,000         16,864,000         358,500         2,494,500         29,95,500         83%           3/26/21         1945         28,426,000         28,424,000         22,027,000         1,460,500         4,936,500         83%           3/26/21         1946         27,324,000         22,842,000         17,485,000         2,857,500         2,499,500         89%           4/28/21         1947         29,032,000         30,081,000         25,480,000         324,600         4,276,400</td>	Read Date         Number of Connections         Pumped         Meters         Billed Use         Other           9/25/20         1944         30,690,000         32,264,000         29,052,000         306,000           10/27/20         1945         33,821,000         34,748,000         29,778,000         829,200           11/25/20         1946         30,395,000         28,806,000         25,215,000         354,750           12/29/20         1945         23,429,000         25,328,000         21,950,000         472,500           1/27/21         1945         20,074,000         19,717,000         16,864,000         358,500           2/26/21         1945         28,426,000         28,424,000         22,027,000         1,460,500           3/26/21         1946         27,324,000         22,842,000         17,485,000         28,857,500           4/28/21         1947         29,032,000         30,081,000         25,480,000         324,600           5/28/21         1947         31,582,000         28,727,000         20,964,000         4,975,275           6/29/21         1947         31,582,000         27,910,000         25,649,000         33,491,500           8/30/21         1947         42,426,000         4	Read Date         Number of Connections         Pumped         Meters         Billed Use         Other         Gal.s Loss (-)           9/25/20         1944         30,690,000         32,264,000         29,052,000         306,000         2,906,000           10/27/20         1945         33,821,000         34,748,000         29,778,000         829,200         4,140,800           11/25/20         1946         30,395,000         28,806,000         25,215,000         354,750         3,236,250           12/29/20         1945         23,429,000         25,328,000         21,950,000         472,500         2,905,500           1/27/21         1945         20,074,000         19,717,000         16,864,000         358,500         2,494,500           2/26/21         1945         28,426,000         28,424,000         22,027,000         1,460,500         4,936,500           3/26/21         1946         27,324,000         22,842,000         17,485,000         2,857,500         2,499,500           4/28/21         1947         29,032,000         30,081,000         25,480,000         324,600         4,276,400           5/28/21         1947         31,582,000         28,727,000         20,964,000         4,975,275         2,787,725	Read Date         Number of Connections         Pumped         Meters         Billed Use         Other         Gal.s Loss (-)         Accounted For %           9/25/20         1944         30,690,000         32,264,000         29,052,000         306,000         2,906,000         91%           10/27/20         1945         33,821,000         34,748,000         29,778,000         829,200         4,140,800         88%           11/25/20         1946         30,395,000         28,806,000         25,215,000         354,750         3,236,250         89%           12/29/20         1945         23,429,000         25,328,000         21,950,000         472,500         2,905,500         89%           1/27/21         1945         20,074,000         19,717,000         16,864,000         358,500         2,494,500         29,95,500         83%           3/26/21         1945         28,426,000         28,424,000         22,027,000         1,460,500         4,936,500         83%           3/26/21         1946         27,324,000         22,842,000         17,485,000         2,857,500         2,499,500         89%           4/28/21         1947         29,032,000         30,081,000         25,480,000         324,600         4,276,400

.041,000 gallons to HC151 during freeze 000 Kroger leak /water received from HC151 - 1,041,000

ooo for water break at 7811 Lake Mist + 1,000,000 flushed by contractors

15 Nov 2021 12:20:41PM CST

Go Green! Think before you print.

DISTRICT: HARRIS COUNTY MUD 132

INVOICE NO. 1134797 - DETAIL

Work Type / Sub	Date	WO	Address	Task Details	Equipment	Labor	Materials/Other	Sales Tax	<b>Total Costs</b>	B/C
Category Administrative	Complete	Number			Costs	Costs	Service Costs	Total		
Administrative										
Services										
	10/18/2021	2684974	8502	Deliver or Post Notices in a District	\$4.00	\$16.55	\$1.49	\$0.00	\$22.04	N
			Rebawood Dr	Area; Post meeting notice						
				Administrative Services Total	\$4.00	\$16.55	\$1.49	\$0.00	\$22.04	
				AD Total	\$4.00	\$16.55	\$1.49	\$0.00	\$22.04	
Maintenance, Lift										
LS1										
General Maintenance & Repairs										
	10/8/2021	2678414	8411 Fm 1960 Rd E	Meet and/or Assist Consultants or Contractors at a Lift Station; meet contractor	\$36.00	\$148.96	\$0.00	\$0.00	\$184.96	N
	10/11/2021	2679177	8411 Fm 1960 Rd E	Investigate a Problem at a Lift Station; Autodialer Call Out	\$32.00	\$148.95	\$0.00	\$0.00	\$180.95	N
	10/14/2021	2682589	8411 Fm 1960 Rd E	Investigate a Problem at a Lift Station; Pumps vibrating	\$20.00	\$82.75	\$0.00	\$0.00	\$102.75	N
	10/14/2021	2682885	8411 Fm 1960 Rd E	Investigate a Problem at a Lift Station; Autodialer Call Out high wet well	\$40.00	\$248.26	\$0.00	\$0.00	\$288.26	N
	10/16/2021	2683563	8411 Fm 1960 Rd E	Investigate a Problem at a Lift Station; high wet well	\$36.00	\$223.43	\$0.00	\$0.00	\$259.43	N
	10/29/2021	2694298	8411 Fm 1960 Rd E	General Repair or Maintenance of an Asset at a Lift Station; yard maintenance	\$20.00	\$82.75	\$0.00	\$0.00	\$102.75	N
	11/1/2021	2698543	8411 Fm 1960 Rd E	Investigate a Problem at a Lift Station; Pump vibrating	\$16.00	\$66.20	\$0.00	\$0.00	\$82.20	N
				General Maintenance & Repairs Total	\$200.00	\$1,001.30	\$0.00	\$0.00	\$1,201.30	
Maintenance										
	8/18/2021	2629022	8411 Fm 1960 Rd E	General Repair of a Lift Station Asset; check security lighting and canopy lights not working	\$320.00	\$1,209.40	\$240.74	\$0.00	\$1,770.14	N
	8/12/2021	2644535	8411 Fm 1960 Rd E	Cellular Communications Monthly Service Fee; Sched#: 4673 SchedType: ELEC DateSched: 09/01/21	\$0.00	\$0.00	\$200.00	\$0.00	\$200.00	N
	10/11/2021	2675158	8411 Fm 1960 Rd E	General Repair of a Lift Station Asset; Replace lift pump 1 check valve	\$275.00	\$750.34	\$3,685.13	\$0.00	\$4,710.47	N
	9/12/2021	2679529	8411 Fm 1960 Rd E	Cellular Communications Monthly Service Fee; Sched#: 4673 SchedType: ELEC DateSched: 10/01/21	\$0.00	\$0.00	\$200.00	\$0.00	\$200.00	N
	10/11/2021	2679685	8411 Fm 1960 Rd E	General Repair of a Lift Station Asset; Pull and clean lift pump 1	\$165.00	\$450.21	\$5.42	\$0.00	\$620.63	N
				Maintenance Total	\$760.00	\$2,409.95	\$4,331.29	\$0.00	\$7,501.24	
Other Maintenance										

15 Nov 2021 12:20:41PM CST

Go Green! Think before you print.

DISTRICT: HARRIS COUNTY MUD 132

INVOICE NO. 1134797 - DETAIL

Work Type / Sub Category	Date Complete	WO Number	Address	Task Details	Equipment Costs	Labor Costs	Materials/Other Service Costs	Sales Tax Total	<b>Total Costs</b>	B/C
	9/28/2021	2647027	8411 Fm 1960 Rd E	Lift Station Cleanup; Sched#: 7057 SchedType: CSEM DateSched: 09/01/21	\$3,470.20	\$1,575.82	\$1,004.82	\$0.00	\$6,050.84	N
				Other Maintenance Total	\$3,470.20	\$1,575.82	\$1,004.82	\$0.00	\$6,050.84	
Predictive Maintenance										
	10/29/2021	2671584	8411 Fm 1960 Rd E	One Month Generator Load Test PM (Mechanical) must verify work type; Sched#: 7308 SchedType: ELEC DateSched: 10/01/21	\$32.00	\$75.49	\$2.09	\$0.00	\$109.58	N
				Predictive Maintenance Total	\$32.00	\$75.49	\$2.09	\$0.00	\$109.58	
				LS1 Total	\$4,462.20	\$5,062.56	\$5,338.20	\$0.00	\$14,862.96	i
LS2										
Predictive Maintenance										
	10/28/2021	2671585	7603 Kings River Pt	One Month Generator Load Test PM (Mechanical) must verify work type; Sched#: 7309 SchedType: ELEC DateSched: 10/01/21	\$48.00	\$113.23	\$2.09	\$0.00	\$163.32	N
				Predictive Maintenance Total	\$48.00	\$113.23	\$2.09	\$0.00	\$163.32	
				LS2 Total	\$48.00	\$113.23	\$2.09	\$0.00	\$163.32	
LS3										
Predictive Maintenance										
	10/28/2021	2671586	21310 Atascocita Point Dr	One Month Generator Load Test PM (Mechanical) must verify work type; Sched#: 7310 SchedType: ELEC DateSched: 10/01/21	\$48.00	\$113.23	\$2.09	\$0.00	\$163.32	N
				Predictive Maintenance Total	\$48.00	\$113.23	\$2.09	\$0.00	\$163.32	
				LS3 Total	\$48.00	\$113.23	\$2.09	\$0.00	\$163.32	i
				LS Total	\$4,558.20	\$5,289.02	\$5,342.38	\$0.00	\$15,189.60	
Maintenance, Sewer										
General Maintenance & Repairs										
	9/30/2021	2672099	20431 Perryoak Dr	Investigate a Sewer System Problem; sewer back up	\$24.00	\$105.94	\$22.01	\$0.00	\$151.95	N
	10/4/2021	2672573	HC132 District Area	Cleaning of a Sewer System;	\$0.00	\$0.00	\$1,308.33	\$0.00	\$1,308.33	N
	10/14/2021	2682839	19807 Sweetgum Forest Dr	Investigate a Sewer System Problem; cs email reporting a strong sewage smell backing up into home	\$44.00	\$193.02	\$0.57	\$0.00	\$237.59	N
	10/21/2021	2684669	8346 Atascocita Lake Way	Investigate a Sewer System Problem; cci to report sinkhole in front yard	\$24.00	\$70.19	\$15.75	\$0.00	\$109.94	N
	10/22/2021	2689121	HC132 District Area	Investigate a Sewer System Problem; investigate sewer issue	\$12.00	\$45.83	\$4.46	\$0.00	\$62.29	N
	10/27/2021	2689144	HC132 District Area	Cleaning of a Sewer System; monthly dpart	\$40.00	\$116.98	\$1.49	\$0.00	\$158.47	N

15 Nov 2021 12:20:41PM CST

Go Green! Think before you print.

DISTRICT: HARRIS COUNTY MUD 132

INVOICE NO. 1134797 - DETAIL

Work Type / Sub Category	Date Complete	WO Number	Address	Task Details	Equipment Costs	Labor Costs	Materials/Other Service Costs	Sales Tax Total	<b>Total Costs</b>	B/C
Category	Complete	Number		General Maintenance & Repairs Total	\$144.00	\$531.96	\$1,352.60		\$2,028.56	
				MS Total	\$144.00	\$531.96	\$1,352.60	\$0.00	\$2,028.56	
Maintenance, Water										
Construction Maintenance										
	7/26/2021	2612018	HC132 District Area	Repair, Replace, Adjust, Recondition a Water System Asset; Make 2" test tap in front of Lupe Tortilla FM1960	\$208.00	\$625.52	\$857.56	\$0.00	\$1,691.08	N
	7/26/2021	2612401	HC132 District Area	Repair, Replace, Adjust, Recondition a Water System Asset; Make 2" test tap in front of Target FM1960	\$128.00	\$384.93	\$859.05	\$0.00	\$1,371.97	N
	10/12/2021	2679185	7811 Fm 1960 E	Locate a Water System Asset; Non emergency Front Dinero dr locate water line	\$418.75	\$614.67	\$11.65	\$0.00	\$1,045.07	N
	10/15/2021	2682999	19300 W Lake Houston Pkwy	Repair a Water System Main Line; ***Emergency*** F/E- repair water main x st-Dinero Dr	\$1,016.91	\$2,014.95	\$0.00	\$0.00	\$3,031.86	N
				Construction Maintenance Total	\$1,771.66	\$3,640.06	\$1,728.26	\$0.00	\$7,139.98	
General Maintenance & Repairs										
	10/6/2021	2670811	20719 Atascocita Shores Dr	Read Meter Only - Misread, High, Low, Reverse - From Billing Department; Take photos and send them to Derek	\$4.00	\$11.70	\$2.97	\$0.00	\$18.67	N
	10/14/2021	2672612	HC132 District Area	Flushing of a Water System; monthly flush	\$160.00	\$467.93	\$7.43	\$0.00	\$635.36	N
	10/5/2021	2674039	HC132 District Area	Investigate a Water System Problem; Atascocita Shores - A water district sign fell down going to see what is needed to fix the sign and fix it	\$44.00	\$142.59	\$0.00	\$0.00	\$186.59	N
	10/6/2021	2674537	HC132 District Area	Investigate a Water System Problem; Billing- Buried meter 60819873 Atascocita Plaza, Space D -vacan bldg	\$20.00	\$58.49	\$1.49	\$0.00	\$79.98	N
	10/11/2021	2674538	7811 Fm 1960 E	Investigate a Water System Problem; Billing- Buried meter 1" 53032641- Metro Church of Hou	\$4.00	\$11.70	\$1.49	\$0.00	\$17.19	N
	10/6/2021	2674539	HC132 District Area	Investigate a Water System Problem; Billing- Buried meter 60475815 NE Corner 1960/ Kings Pky	\$4.00	\$11.70	\$1.49	\$0.00	\$17.19	N

15 Nov 2021 12:20:41PM CST

Go Green! Think before you print.

DISTRICT: HARRIS COUNTY MUD 132

INVOICE NO. 1134797 - DETAIL

Work Type / Sub Category	Date Complete	WO Number	Address	Task Details	Equipment Costs	Labor Costs	Materials/Other Service Costs	Sales Tax Total	Total Costs	B/C
	10/5/2021	2674542	20318 Sunny Shores Dr	Investigate a Water System Problem; Billing- Buried meter 200046938	\$24.00	\$69.84	\$2.97	\$0.00	\$96.81	N
	10/6/2021	2674543	7355 Fm 1960 E FL	Investigate a Water System Problem; Billing- Buried meter 70084144	\$4.00	\$11.70	\$1.49	\$0.00	\$17.19	N
	10/6/2021	2674544	7355 Fm 1960 E Irr 1	Investigate a Water System Problem; Billing- Buried meter- Lowe's 70273468	\$4.00	\$11.70	\$1.49	\$0.00	\$17.19	N
	10/6/2021	2674545	7355 Fm 1960 E Irr 1	Investigate a Water System Problem; Billing- Flooded meter- Lowe's 210326161	\$4.00	\$11.70	\$1.49	\$0.00	\$17.19	N
	10/6/2021	2674547	7359 Fm 1960 E Irr 1	Investigate a Water System Problem; Billing- Flooded meter- Chili's 210507786	\$4.00	\$11.70	\$1.49	\$0.00	\$17.19	N
	10/6/2021	2674549	7411 Fm 1960 E Irr 1	Investigate a Water System Problem; Billing- Buried meter- Wells Fargo 00618084	\$4.00	\$11.70	\$1.49	\$0.00	\$17.19	N
	10/6/2021	2674551	7407 FM 1960 E	Investigate a Water System Problem; Billing- Flooded meter- HEB 210828913	\$4.00	\$11.70	\$1.49	\$0.00	\$17.19	N
	10/8/2021	2674553	8600 FM 1960 DOM	Investigate a Water System Problem; Billing- Gate Locked- Domestic 00349620	\$25.22	\$23.40	\$1.49	\$0.00	\$50.11	N
	10/8/2021	2674554	8600 FM 1960 IRRG	Investigate a Water System Problem; Billing- Gate Locked- Irrigation 00970791	\$8.00	\$23.40	\$1.49	\$0.00	\$32.89	N
	10/5/2021	2675550	HC132 District Area	Investigate Water System Leak; Investigate irr leak	\$12.00	\$45.83	\$0.00	\$0.00	\$57.83	N
	10/6/2021	2675969	8222 Amber Cove Dr	Read Meter, Check For Leaks, Customer Requested; Please re- read, checks for leaks and tag door with results	\$8.00	\$23.40	\$0.23	\$0.00	\$31.63	N
	10/6/2021	2676338	20208 Atascocita Shores Dr	Investigate a Water System Problem; remove orange fence in back yard	\$4.00	\$11.70	\$1.49	\$0.00	\$17.19	N
	10/6/2021	2676545	6626 Fm 1960 E	Investigate Water System Leak; Investigate leak	\$20.00	\$76.39	\$0.56	\$0.00	\$96.95	N
	10/6/2021	2676593	HC132 District Area	Meet and/or Assist Consultants or Contractors at a Water System; Having meeting with engineer about 132 project	\$16.00	\$61.11	\$0.00	\$0.00	\$77.11	N
	10/11/2021	2676631	6621 Fm 1960 E	No Water Call, Investigate Problem; customer states several tenants reporting no water	\$48.00	\$150.94	\$0.57	\$0.00	\$199.51	N

15 Nov 2021 12:20:41PM CST

DISTRICT: HARRIS COUNTY MUD 132 Go Green! Think before you print.

INVOICE NO. 1134797 - DETAIL

1111010E110: 1104707 DE1

Work Type / Sub Category	Date Complete	WO Number	Address	Task Details	Equipment Costs	Labor Costs	Materials/Other Service Costs	Sales Tax Total	<b>Total Costs</b>	B/C
oategory y	10/7/2021	2677343	7927 Fm 1960 E	Investigate a Water System Problem; investigate issues with water	\$8.00	\$23.40	\$0.56	\$0.00	\$31.96	N
	10/8/2021	2677786	7927 Fm 1960 E	Investigate a Water System Problem; Investigating water leak that was fixed earlier	\$8.00	\$23.40	\$0.00	\$0.00	\$31.40	N
	10/8/2021	2678093	19515 Autumn Creek Ln	Read Meter, Check For Leaks, Customer Requested; check for leak, test accuracy, tag door	\$8.00	\$23.40	\$0.23	\$0.00	\$31.63	N
	10/8/2021	2678438	19250 W Lake Houston Pkwy Dom2	Investigate a Water System Problem; mgr at kroger low water pressure	\$24.00	\$70.19	\$0.57	\$0.00	\$94.76	N
	10/11/2021	2678934	20906 Atascocita Point Dr	Read Meter, Check For Leaks, Customer Requested; Please check meter for leak and reread meter tag door with read	\$12.00	\$35.09	\$2.06	\$0.00	\$49.15	N
	10/11/2021	2678957	19603 Pine Echo Dr	Customer Move Out - Read Meter, Disconnect or Turn Off Service;	\$0.00	\$0.00	\$25.00	\$0.00	\$25.00	N
	10/11/2021	2678958	20423 Woodsong Ct	Customer Move Out - Read Meter, Disconnect or Turn Off Service;	\$0.00	\$0.00	\$25.00	\$0.00	\$25.00	N
	10/11/2021	2679065	19603 Pine Echo Dr	Customer Move In - Read Meter, Reconnect or Turn On Service;	\$0.00	\$0.00	\$25.00	\$0.00	\$25.00	N
	10/11/2021	2679066	20423 Woodsong Ct	Customer Move In - Read Meter, Reconnect or Turn On Service;	\$0.00	\$0.00	\$25.00	\$0.00	\$25.00	Ν
	10/11/2021	2679067	7911 Deaton Dr	Customer Move In - Read Meter, Reconnect or Turn On Service;	\$0.00	\$0.00	\$25.00	\$0.00	\$25.00	Ν
	10/11/2021	2679319	19526 Autumn Creek Ln	Customer Move In - Read Meter, Reconnect or Turn On Service;	\$0.00	\$0.00	\$25.00	\$0.00	\$25.00	Ν
	10/12/2021	2680388	20427 Perryoak Dr	Investigate Water System Leak; customer states after repairs meter has been showing usage when nothing is running in home	\$12.00	\$35.09	\$0.57	\$0.00	\$47.66	N
	10/12/2021	2680572	6946 Fm 1960 E	Investigate Water System Leak; Leak at meter.	\$16.00	\$61.11	\$6.51	\$0.00	\$83.62	N
	10/27/2021	2680695	6700 Fm 1960 E Sonic	Locate a Water System Asset; CONFIRM REPAIR HAS BEEN COMPLETED - FEBCO 765 1" - SERIAL H693884 - BOTH BOBBIT AND HYDRANT NEED TO BE ON OUTFLOW SIDE	\$28.00	\$212.72	\$0.00	\$0.00	\$240.72	N
	10/13/2021	2681098	19603 Pine Cluster Ln	Customer Move Out - Read Meter, Disconnect or Turn Off Service;	\$0.00	\$0.00	\$25.00	\$0.00	\$25.00	N
	10/13/2021	2681099	19807 Sweetgum Forest Dr	Customer Move Out - Read Meter, Disconnect or Turn Off Service;	\$0.00	\$0.00	\$25.00	\$0.00	\$25.00	N
	10/13/2021	2681139	19603 Pine Cluster Ln	Customer Move In - Read Meter, Reconnect or Turn On Service;	\$0.00	\$0.00	\$25.00	\$0.00	\$25.00	N
	10/13/2021	2681140	19807 Sweetgum Forest Dr	Customer Move In - Read Meter, Reconnect or Turn On Service;	\$0.00	\$0.00	\$25.00	\$0.00	\$25.00	
	10/13/2021	2681414	19703 Fairway Island Dr	Turn On Water Service After Disconnect for Non Payment;	\$0.00	\$0.00	\$25.00	\$0.00	\$25.00	N

15 Nov 2021 12:20:41PM CST

Go Green! Think before you print.

**DISTRICT: HARRIS COUNTY MUD 132** 

INVOICE NO. 1134797 - DETAIL

Work Type / Sub Category	Date Complete	WO Number	Address	Task Details	Equipment Costs	Labor Costs	Materials/Other Service Costs	Sales Tax Total	Total Costs	B/C
J	10/13/2021	2681663	HC132 District Area	Meet and/or Assist Consultants or Contractors at a Water System; Have meeting with engineer and contractors	\$12.00	\$45.83	\$0.00		\$57.83	N
	10/14/2021	2681840	8234 Lake Shore Villa Dr	Investigate a Water System Problem; cs email request - brown water	\$16.00	\$70.19	\$0.57	\$0.00	\$86.76	N
	10/14/2021	2682063	18610 Atasca Oaks Dr	Customer Move Out - Read Meter, Disconnect or Turn Off Service;	\$0.00	\$0.00	\$25.00	\$0.00	\$25.00	N
	10/14/2021	2682463	18906 Atasca Oaks Dr	Customer Move Out - Read Meter, Disconnect or Turn Off Service;	\$0.00	\$0.00	\$25.00	\$0.00	\$25.00	N
	10/14/2021	2682727	18906 Atasca Oaks Dr	Customer Move In - Read Meter, Reconnect or Turn On Service;	\$0.00	\$0.00	\$25.00	\$0.00	\$25.00	N
	10/21/2021	2682952	19300 W Lake Houston Pkwy	Investigate Water System Leak; inv main break OPS called in/	\$508.00	\$2,135.15	\$3.54	\$0.00	\$2,646.69	N
	10/19/2021	2683166	HC132 District Area	Meet and/or Assist Consultants or Contractors at a Water System; Check on mtrs for completion	\$120.00	\$458.32	\$0.00	\$0.00	\$578.32	N
	10/15/2021	2683221	HC132 District Area	Flushing of a Water System; Flushing due to a main break	\$40.00	\$117.71	\$1.49	\$0.00	\$159.20	N
	10/15/2021	2683225	20310 Arrow Cove Dr	Investigate Poor Water Quality of a Water System; customer reporting sewer smell in water	\$20.00	\$58.85	\$1.49	\$0.00	\$80.34	N
	10/18/2021	2684282	20511 Spoonwood Dr	Customer Move Out - Read Meter, Disconnect or Turn Off Service;	\$0.00	\$0.00	\$25.00	\$0.00	\$25.00	N
	10/18/2021	2684283	8207 Arrow Cove Ct	Customer Move Out - Read Meter, Disconnect or Turn Off Service;	\$0.00	\$0.00	\$25.00	\$0.00	\$25.00	N
	10/18/2021	2684777	6635 Fm 1960 E	Turn Off Water Service-Customer Requested for Repair; turn off meter for repairs. Location is behind ross	\$0.00	\$0.00	\$25.00	\$0.00	\$25.00	N
	10/21/2021	2684898	21010 Kings River Pt	Investigate Water System Leak; cs email req- hydrant possibly leaking underground	\$12.00	\$35.09	\$2.06	\$0.00	\$49.15	N
	10/19/2021	2684916	8207 Arrow Cove Ct	Customer Move In - Read Meter, Reconnect or Turn On Service;	\$0.00	\$0.00	\$25.00	\$0.00	\$25.00	N
	10/18/2021	2684969	8331 Laurel Leaf Ln	Read Meter, Check For Leaks, Customer Requested; Per customer's request please check for leaks and accuracy	\$8.00	\$23.40	\$0.23	\$0.00	\$31.63	N
	10/19/2021	2685489	8331 Laurel Leaf Ln	Read Meter, Check For Leaks, Customer Requested;	\$8.00	\$23.40	\$0.57	\$0.00	\$31.97	N
	10/19/2021	2685610	7353 Fm 1960 E	Investigate Water System Leak; customer reports a pipe that is located between the IHOP and FM 1960 E, is leaking water into the street. please investigate.	\$12.00	\$35.09	\$3.54	\$0.00	\$50.63	N
	10/21/2021	2686038	20103 Atascocita Shores Dr Irr 1	Read Meter Only - Misread, High, Low, Reverse - From Billing Department; read meter	\$8.00	\$23.40	\$2.97	\$0.00	\$34.37	N
	10/19/2021	2686042	8001 Fm 1960 E Irr 1	Read Meter Only - Misread, High, Low, Reverse - From Billing Department; read meter	\$4.00	\$11.70	\$2.97	\$0.00	\$18.67	N

15 Nov 2021 12:20:41PM CST

Go Green! Think before you print.

DISTRICT: HARRIS COUNTY MUD 132

INVOICE NO. 1134797 - DETAIL

Work Type / Sub	Date	WO	Address	Task Details	Equipment	Labor	Materials/Other	Sales Tax	<b>Total Costs</b>	B/C
Category	10/19/2021	Number 2686149	20511 Spoonwood Dr	Customer Move In - Read Meter, Reconnect or Turn On Service;	\$0.00	\$0.00	Service Costs \$25.00	**Total	\$25.00	N
	10/18/2021	2686359	19515 Autumn Creek Ln	AMR Endpoint Repair or Replace;	\$0.00	\$0.00	\$137.50	\$0.00	\$137.50	N
	10/20/2021	2686949	8211 Shoregrove Dr	Investigate Water System Leak; please investigate leak at meter	\$16.00	\$46.79	\$3.54	\$0.00	\$66.33	N
	10/20/2021	2687067	8211 Shoregrove Dr	Relocate, Repair, Replace or Recondition Water System Asset; replace a cut stop	\$56.00	\$176.10	\$114.61	\$0.00	\$346.71	N
	10/20/2021	2687129	HC132 District Area	Investigate Water System Leak; Investigate leak	\$16.00	\$61.11	\$13.37	\$0.00	\$90.48	N
	10/20/2021	2687182	8211 Shoregrove Dr	Repair, Replace or Adjust a Water Meter Box Assembly; replace damaged meter box	\$8.00	\$26.92	\$22.77	\$0.00	\$57.69	N
	10/20/2021	2687185	HC132 District Area	Investigate Water System Leak; > 21305 Atascocita point > Investigate leak	\$12.00	\$45.83	\$5.94	\$0.00	\$63.77	N
	10/20/2021	2687249	HC132 District Area	Meet and/or Assist Consultants or Contractors at a Water System; Meeting with engineers and contractors	\$16.00	\$61.11	\$0.00	\$0.00	\$77.11	N
	10/21/2021	2687497	19611 Pine Cluster Ln	Customer Move Out - Read Meter, Disconnect or Turn Off Service;	\$0.00	\$0.00	\$25.00	\$0.00	\$25.00	N
	10/21/2021	2687715	19611 Pine Cluster Ln	Customer Move In - Read Meter, Reconnect or Turn On Service; NEW SERV	\$0.00	\$0.00	\$25.00	\$0.00	\$25.00	N
	10/22/2021	2688054	8001 Fm 1960 E	Investigate a Water System Problem; check meter for derek	\$8.00	\$23.40	\$1.49	\$0.00	\$32.89	N
	10/21/2021	2688055	20103 Atascocita Shores Dr Irr 1	Investigate a Water System Problem; check meter for derek	\$24.00	\$70.19	\$2.97	\$0.00	\$97.16	N
	10/27/2021	2688198	20700 Atascocita Shores Dr	AMR Communication Error; ACTIVATE ENDPOINT WITH HANDHELD	\$32.00	\$93.59	\$1.49	\$0.00	\$127.07	N
	10/21/2021	2688298	HC132 District Area	Meet and/or Assist Consultants or Contractors at a Water System; Meeting mike Vega to get a remote for a job in 132	\$12.00	\$35.09	\$0.57	\$0.00	\$47.67	N
	10/22/2021	2689181	HC132 District Area	Meet and/or Assist Consultants or Contractors at a Water System; build stuff for 132	\$44.00	\$168.05	\$530.63	\$0.00	\$742.68	N
	10/22/2021	2689549	20723 Atascocita Shores Dr	Investigate Water System Leak; leak by curb	\$28.00	\$122.22	\$0.57	\$0.00	\$150.79	N
	10/25/2021	2689810	6925 Fm 1960 E	Customer Move Out - Read Meter, Disconnect or Turn Off Service;	\$0.00	\$0.00	\$25.00	\$0.00	\$25.00	N
	10/25/2021	2689811	6925 Fm 1960 E Irr 1	Customer Move Out - Read Meter, Disconnect or Turn Off Service;	\$0.00	\$0.00	\$25.00	\$0.00	\$25.00	N
	10/25/2021	2689900	6925 Fm 1960 E	Customer Move In - Read Meter, Reconnect or Turn On Service;	\$0.00	\$0.00	\$25.00	\$0.00	\$25.00	N
	10/25/2021	2689901	6925 Fm 1960 E Irr 1	Customer Move In - Read Meter, Reconnect or Turn On Service;	\$0.00	\$0.00	\$25.00	\$0.00	\$25.00	N

15 Nov 2021 12:20:41PM CST

Go Green! Think before you print.

DISTRICT: HARRIS COUNTY MUD 132

INVOICE NO. 1134797 - DETAIL

Work Type / Sub Category	Date Complete	WO Number	Address	Task Details	Equipment Costs	Labor Costs	Materials/Other Service Costs	Sales Tax Total	<b>Total Costs</b>	B/C
	10/25/2021	2690318	20006 Sweetgum Forest Dr	Turn Off Water Service-Customer Requested for Repair; cci to have valve turn off due to leak in hm	\$0.00	\$0.00	\$25.00	\$0.00	\$25.00	N
	10/25/2021	2690573	20114 Pinehurst Dr	Meet and/or Assist Consultants or Contractors at a Water System; Per Dylan meet with customer and let them know That they need to pay their bill	\$12.00	\$35.09	\$0.57	\$0.00	\$47.66	N
	10/26/2021	2691113	8002 Pine Green Ln	Customer Move Out - Read Meter, Disconnect or Turn Off Service;	\$0.00	\$0.00	\$25.00	\$0.00	\$25.00	N
	10/27/2021	2691835	8114 Rebawood Dr	Investigate Water System Leak; WATER LEAKING IN THE STREET PLS INVESTIGATE	\$12.00	\$35.09	\$2.06	\$0.00	\$49.15	N
	10/29/2021	2692853	20006 Sweetgum Forest Dr	Relocate, Repair, Replace or Recondition Water System Asset; Replacement of the curb stop	\$24.00	\$70.19	\$43.95	\$0.00	\$138.14	N
	10/27/2021	2693004	HC132 District Area	Hang Tags in District Area (Delinquent, NSF, customer service notice, boil water notices (active & resend), VWU); hang red tags	\$44.00	\$128.68	\$7.62	\$0.00	\$180.30	N
	11/1/2021	2693611	21314 Atascocita Place Dr	Customer Move Out - Read Meter, Disconnect or Turn Off Service;	\$0.00	\$0.00	\$25.00	\$0.00	\$25.00	N
	10/28/2021	2693612	19935 18th Fairway Dr	Customer Move Out - Read Meter, Disconnect or Turn Off Service;	\$0.00	\$0.00	\$25.00	\$0.00	\$25.00	N
	10/28/2021	2693694	19935 18th Fairway Dr	Customer Move In - Read Meter, Reconnect or Turn On Service;	\$0.00	\$0.00	\$25.00	\$0.00	\$25.00	N
	10/28/2021	2694505	7359 Fm 1960 E	Read Meter Only - Misread, High, Low, Reverse - From Billing Department; Verifying meter info for Derek	\$8.00	\$23.40	\$1.49	\$0.00	\$32.88	N
	10/28/2021	2694507	7355 Fm 1960 E	Read Meter Only - Misread, High, Low, Reverse - From Billing Department; Verifying meter info for Derek	\$8.00	\$23.40	\$1.49	\$0.00	\$32.89	N
	10/29/2021	2695613	HC132 District Area	Hang Tags in District Area (Delinquent, NSF, customer service notice, boil water notices (active & resend), VWU); Hang green tags	\$16.00	\$46.79	\$0.69	\$0.00	\$63.48	N
	11/1/2021	2696565	20115 Atascocita Shores Dr	Read Meter, Check For Leaks, Customer Requested; cs email requesting meter check for accuracy and leaks, customer reported smart meter is showing 2 Gal per hour	\$8.00	\$23.40	\$0.23	\$0.00	\$31.63	N
	10/30/2021	2697006	19507 Atascocita Shores Dr	Investigate Water System Leak; water coming out of the ground on the side of home near street pls investigate and leave door tag for customer	\$24.00	\$105.94	\$0.57	\$0.00	\$130.51	N
	10/31/2021	2697362	8622 Pines Place Dr	Investigate Water System Leak; Leak at meter	\$32.00	\$141.25	\$0.57	\$0.00	\$173.82	N
	11/1/2021	2697648	8526 Pines Place Dr	Customer Move Out - Read Meter, Disconnect or Turn Off Service;	\$0.00	\$0.00	\$25.00	\$0.00	\$25.00	N

15 Nov 2021 12:20:41PM CST

Go Green! Think before you print.

**DISTRICT: HARRIS COUNTY MUD 132** 

INVOICE NO. 1134797 - DETAIL

Work Type / Sub Category	Date Complete	WO Number	Address	Task Details	Equipment Costs	Labor Costs	Materials/Other Service Costs	Sales Tax Total	<b>Total Costs</b>	B/C
Category	11/1/2021	2697649	8607 Pines Place Dr	Customer Move Out - Read Meter, Disconnect or Turn Off Service;	\$0.00	\$0.00	\$25.00	\$0.00	\$25.00	N
	11/1/2021	2698637	20307 Sunny Shores Dr	Customer Move In - Read Meter, Reconnect or Turn On Service; new service	\$0.00	\$0.00	\$25.00	\$0.00	\$25.00	N
	11/2/2021	2699210	20309 Sunny Shores Dr D	Customer Move In - Read Meter, Reconnect or Turn On Service;	\$0.00	\$0.00	\$25.00	\$0.00	\$25.00	N
	11/2/2021	2699455	21314 Atascocita Place Dr	Customer Move In - Read Meter, Reconnect or Turn On Service;	\$0.00	\$0.00	\$25.00	\$0.00	\$25.00	Ν
	11/2/2021	2699487	20309 Sunny Shores Dr D	Reinstall Water Meter;	\$0.00	\$0.00	\$50.00	\$0.00	\$50.00	N
	11/2/2021	2699661	8603 Pines Place Dr	Customer Move In - Read Meter, Reconnect or Turn On Service; cs email req- turn on new service	\$0.00	\$0.00	\$25.00	\$0.00	\$25.00	N
	11/2/2021	2699757	8300 Fm 1960 E	Turn Off Water Service-Customer Requested for Repair; Hello, customer called requesting water be turned off today due to leak property. Thank you!	\$0.00	\$0.00	\$25.00	\$0.00	\$25.00	N
				General Maintenance & Repairs Total	\$1,769.22	\$6,346.48	\$1,932.14	\$0.00	\$10,047.84	
Inspections										
	10/22/2021	2680702	7353 Fm 1960 E Irr 1	Backflow Prevention Inspection - Commercial; INSPECT AFTER REPAIR/REPLACE	\$0.00	\$0.00	\$100.00	\$0.00	\$100.00	N
				Inspections Total	\$0.00	\$0.00	\$100.00	\$0.00	\$100.00	
Lab Fees or Laboratory Sampling										
	9/30/2021	2647339	HC132 District Area	Purchase Laboratory Services for Water System Asset;	\$0.00	\$0.00	\$441.10	\$0.00	\$441.10	Z
				Lab Fees or Laboratory Sampling Total	\$0.00	\$0.00	\$441.10	\$0.00	\$441.10	
Subcontract										
Services	9/29/2021	2646152	HC132 District Area	Purchase Subcontracted Services for Water System; Sept	\$0.00	\$0.00	\$1,930.59	\$0.00	\$1,930.59	N
	10/8/2021	2679838	8322 Amber Cove Dr	Purchase Subcontracted Services for Construction; level and sod	\$0.00	\$0.00	\$635.80	\$0.00	\$635.80	N
	10/8/2021	2679839	20314 Sunny Shores Dr	Purchase Subcontracted Services for Construction; Level and sod	\$0.00	\$0.00	\$990.00	\$0.00	\$990.00	N
	10/28/2021	2693504	HC132 District Area	Purchase Subcontracted Services for Water System; Hydrant meter	\$0.00	\$0.00	\$1,573.00	\$0.00	\$1,573.00	N
				Subcontract Services Total	\$0.00	\$0.00	\$5,129.39	\$0.00	\$5,129.39	
Taps & Inspections										
	10/22/2021	2680701	7353 Fm 1960 E Irr 1	Backflow Prevention Repairs - Commercial; REPAIR UNIT - WATTS 800M 2" - SERIAL 23991 - FRONT CENTER OF PARKING LOT - 1 AND 2 SHUT OFF VALVES BROKEN -LETTER	\$28.00	\$148.90	\$12.12	\$0.00	\$189.02	N

15 Nov 2021 12:20:41PM CST

Go Green! Think before you print.

**DISTRICT: HARRIS COUNTY MUD 132** 

INVOICE NO. 1134797 - DETAIL

Work Type / Sub	Date	WO	Address	Task Details	Equipment	Labor	Materials/Other	Sales Tax	<b>Total Costs</b>	B/C
Category	Complete	Number		Taps & Inspections Total	Costs \$28.00	Costs \$148.90	Service Costs \$12.12	Total \$0.00	\$189.02	
				MW Total	•	\$10,135.45	\$9.343.01	\$0.00	\$23.047.33	
Maintenance, Water				iiiv Total	ψ0,000.00	ψ10,100.40	ψ3,040.01	ψ0.00	Ψ20,047.00	
WP1										
General										
Maintenance & Repairs										
	10/11/2021	2679275	8502 Rebawood Dr	Meet and/or Assist Consultants or Contractors at a Water Plant; Meet contractor	\$32.00	\$132.40	\$0.00	\$0.00	\$164.40	N
	10/12/2021	2680659	8502 Rebawood Dr	General Repairs of an Asset at a Water Plant; Prep hpt for repairs	\$32.00	\$132.40	\$0.00	\$0.00	\$164.40	N
	10/17/2021	2683229	8502 Rebawood Dr	Investigate a Problem at a Water Plant; LOW GST	\$48.00	\$256.53	\$0.00	\$0.00	\$304.53	N
	10/18/2021	2685015	8502 Rebawood Dr	General Repairs of an Asset at a Water Plant; Calibrate oil dripper	\$12.00	\$49.65	\$0.00	\$0.00	\$61.65	N
	10/18/2021	2685043	8502 Rebawood Dr	Investigate a Problem at a Water Plant; Air compressor malfunction	\$20.00	\$82.75	\$0.00	\$0.00	\$102.75	N
	10/18/2021	2685072	8502 Rebawood Dr	Meet and/or Assist Consultants or Contractors at a Water Plant; Meet contractor	\$4.00	\$16.55	\$0.00	\$0.00	\$20.55	N
	10/20/2021	2687000	8502 Rebawood Dr	Meet and/or Assist Consultants or Contractors at a Water Plant; help contractor	\$4.00	\$16.55	\$0.00	\$0.00	\$20.55	N
	10/21/2021	2687909	8502 Rebawood Dr	Investigate a Problem at a Water Plant; chlorine residual low	\$8.00	\$33.10	\$0.00	\$0.00	\$41.10	N
	10/21/2021	2688588	8502 Rebawood Dr	Meet and/or Assist Consultants or Contractors at a Water Plant; Maintaineance about air leak	\$16.00	\$66.20	\$0.00	\$0.00	\$82.20	N
	10/26/2021	2691955	8502 Rebawood Dr	Investigate a Problem at a Water Plant; Fuel leak on portable generator	\$8.00	\$33.10	\$1.49	\$0.00	\$42.59	N
				General Maintenance & Repairs Total	\$184.00	\$819.23	\$1.49	\$0.00	\$1,004.72	
Maintenance										
	7/12/2021	2619857	8502 Rebawood Dr	Cellular Communications Monthly Service Fee; Sched#: 4676 SchedType: ELEC DateSched: 08/02/21	\$0.00	\$0.00	\$375.00	\$0.00	\$375.00	N
	8/12/2021	2644536	8502 Rebawood Dr	Cellular Communications Monthly Service Fee; Sched#: 4676 SchedType: ELEC DateSched: 09/01/21	\$0.00	\$0.00	\$375.00	\$0.00	\$375.00	N
	9/22/2021	2664012	8502 Rebawood Dr	General Repair of a Water Plant Asset; Charge Materials	\$0.00	\$0.00	\$470.18	\$0.00	\$470.18	N
	9/30/2021	2672037	8502 Rebawood Dr	General Repair of a Water Plant Asset; Check out well shutting off while pumps come on	\$96.00	\$397.91	\$0.00	\$0.00	\$493.91	N

15 Nov 2021 12:20:41PM CST

Go Green! Think before you print.

DISTRICT: HARRIS COUNTY MUD 132

INVOICE NO. 1134797 - DETAIL

Work Type / Sub	Date	WO	Address	Task Details	Equipment	Labor	Materials/Other	Sales Tax	Total Costs	B/C
Category	Complete	Number			Costs	Costs	Service Costs	Total		
	9/30/2021	2672038	8502 Rebawood Dr	General Repair of a Water Plant Asset; Check air compressor not running in auto	\$160.00	\$795.82	\$58.41	\$0.00	\$1,014.23	N
	10/2/2021	2672924	8502 Rebawood Dr	General Repair of a Water Plant Asset; Booster pumps check gst calling out low level	\$160.00	\$1,057.42	\$0.00	\$0.00	\$1,217.42	N
	9/12/2021	2679530	8502 Rebawood Dr	Cellular Communications Monthly Service Fee; Sched#: 4676 SchedType: ELEC DateSched: 10/01/21	\$0.00	\$0.00	\$375.00	\$0.00	\$375.00	N
	10/13/2021	2681273	8502 Rebawood Dr	General Repair of a Water Plant Asset; Open manway on h p t 2	\$165.00	\$406.64	\$18.37	\$0.00	\$590.01	N
	10/16/2021	2683480	8502 Rebawood Dr	General Repair of a Water Plant Asset; HC132-WP1. check well not running	\$192.00	\$1,399.59	\$60.50	\$0.00	\$1,652.09	N
	10/22/2021	2689015	8502 Rebawood Dr	General Repair of a Water Plant Asset; Air line to HPT1	\$330.00	\$986.54	\$28.03	\$0.00	\$1,344.57	N
	10/27/2021	2691998	8502 Rebawood Dr	General Repair of a Water Plant Asset; investigate diesel fuel leak	\$96.00	\$245.92	\$29.74	\$0.00	\$371.66	N
				Maintenance Total	\$1,199.00	\$5,289.84	\$1,790.23	\$0.00	\$8,279.08	
Predictive Maintenance										
	10/28/2021	2671587	8502 Rebawood Dr	One Month Generator Load Test PM (Mechanical) must verify work type; Sched#: 7311 SchedType: ELEC DateSched: 10/01/21	\$80.00	\$188.71	\$2.09	\$0.00	\$270.80	N
				Predictive Maintenance Total	\$80.00	\$188.71	\$2.09	\$0.00	\$270.80	
Subcontract Services										
	10/15/2021	2679202	8502 Rebawood Dr	Purchase Subcontracted Services for Water Plant; Well testing Well 2 and well 3	\$0.00	\$0.00	\$1,265.00	\$0.00	\$1,265.00	N
				Subcontract Services Total	\$0.00	\$0.00	\$1,265.00	\$0.00	\$1,265.00	
				WP1 Total	\$1,463.00	\$6,297.78	\$3,058.81	\$0.00	\$10,819.59	
WP2										
Chemicals										
	9/30/2021	2647238	19441 W Lake Houston Pkwy	Purchase Chemicals for Water Plant;	\$0.00	\$0.00	\$2,477.75	\$0.00	\$2,477.75	N
				Chemicals Total	\$0.00	\$0.00	\$2,477.75	\$0.00	\$2,477.75	
General Maintenance & Repairs										
	10/11/2021	2679276	19441 W Lake Houston Pkwy	Meet and/or Assist Consultants or Contractors at a Water Plant; Meet contractor	\$28.00	\$115.85	\$0.00	\$0.00	\$143.85	N
	10/11/2021	2679428	19441 W Lake Houston Pkwy	Investigate a Problem at a Water Plant; High hpt level	\$16.00	\$82.75	\$0.00	\$0.00	\$98.75	N
	10/13/2021	2681430	19441 W Lake Houston Pkwy	Meet and/or Assist Consultants or Contractors at a Water Plant; Meet engineer.	\$36.00	\$148.96	\$0.00	\$0.00	\$184.96	N

15 Nov 2021 12:20:41PM CST

Go Green! Think before you print.

**DISTRICT: HARRIS COUNTY MUD 132** 

INVOICE NO. 1134797 - DETAIL

Work Type / Sub	Date	WO	Address	Task Details	Equipment	Labor	Materials/Other	Sales Tax	<b>Total Costs</b>	B/C
Category	Complete	Number			Costs	Costs	Service Costs	Total	_	
	10/15/2021	2682931	19441 W Lake Houston Pkwy	Investigate a Problem at a Water Plant; Autodialer Call Out low pressure	\$72.00	\$446.87	\$0.00	\$0.00	\$518.87	N
	10/20/2021	2686997	19441 W Lake Houston Pkwy	General Repairs of an Asset at a Water Plant; High HPT	\$28.00	\$132.40	\$0.00	\$0.00	\$160.40	N
				General Maintenance & Repairs Total	\$180.00	\$926.83	\$0.00	\$0.00	\$1,106.83	
Predictive Maintenance										
	10/27/2021	2671588	19441 W Lake Houston Pkwy	One Month Generator Load Test PM (Mechanical) must verify work type; Sched#: 7312 SchedType: ELEC DateSched: 10/01/21	\$64.00	\$150.97	\$2.09	\$0.00	\$217.06	N
				Predictive Maintenance Total	\$64.00	\$150.97	\$2.09	\$0.00	\$217.06	
				WP2 Total	\$244.00	\$1,077.80	\$2,479.84	\$0.00	\$3,801.64	
				WP Total	\$1,707.00	\$7,375.58	\$5,538.65	\$0.00	\$14,621.23	
Water Tap,										
Taps & Inspections										
	10/4/2021	2654108	7351 Fm 1960 E	Tap Water Commercial (Custom BID); 16" x 6" TS&V Fireline	\$0.00	\$0.00	\$5,259.71	\$0.00	\$5,259.71	N
	10/4/2021	2654113	7351 Fm 1960 E	Tap Water Commercial (Custom BID); 1-1/2" DOMESTIC TAP AND METER	\$0.00	\$0.00	\$4,994.25	\$0.00	\$4,994.25	N
	10/4/2021	2654114	7351 Fm 1960 E Irr 1	Tap Water Commercial (Custom BID); 1" IRRIGATION TAP AND METER	\$0.00	\$0.00	\$3,930.75	\$0.00	\$3,930.75	N
				Taps & Inspections Total	\$0.00	\$0.00	\$14,184.71	\$0.00	\$14,184.71	
				TWC Total	\$0.00	\$0.00	\$14,184.71	\$0.00	\$14,184.71	
			_	Invoice Total	\$9,982.08	\$23,348.56	\$35,762.84	\$0.00	\$69,093.48	

INFRAMARK, LLC 15 Nov 2021 12:20:41PM CST DISTRICT: HARRIS COUNTY MUD 132 Go Green! Think before you print.

INVOICE NO. 1134794 - DETAIL

Work Type / Sub Category	Date Complete	WO Number	Address	Task Details	Equipment Costs	Labor Costs	Materials/Other Service Costs	Sales Tax Total	Total Costs	B/C
Maintenance, Lift										
LS1										
General Maintenance & Repairs										
	10/7/2021	2677150	8411 Fm 1960 Rd E	Meet and/or Assist Consultants or Contractors at a Lift Station; Manually operate lift station	\$168.00	\$984.76	\$0.00	\$0.00	\$1,152.76	N
				General Maintenance & Repairs Total	\$168.00	\$984.76	\$0.00	\$0.00	\$1,152.76	
				LS1 Total	\$168.00	\$984.76	\$0.00	\$0.00	\$1,152.76	
				LS Total	\$168.00	\$984.76	\$0.00	\$0.00	\$1,152.76	
Maintenance, Water										
General Maintenance & Repairs										
	10/27/2021	2690151	HC132 District Area	Meet and/or Assist Consultants or Contractors at a Water System; Locate valves for new water tie in	\$56.00	\$213.88	\$0.00	\$0.00	\$269.88	N
				General Maintenance & Repairs Total	\$56.00	\$213.88	\$0.00	\$0.00	\$269.88	
				MW Total	\$56.00	\$213.88	\$0.00	\$0.00	\$269.88	
				Invoice Total	\$224.00	\$1,198.64	\$0.00	\$0.00	\$1,422.64	

INFRAMARK, LLC 15 Nov 2021 12:20:41PM CST DISTRICT: HARRIS COUNTY MUD 132 Go Green! Think before you print.

**INVOICE DATE: 11/8/2021** 

**INVOICE NO. 1134795 - DETAIL** 

Work Type / Sub Category	Date Complete	WO Number	Address	Task Details	Equipment Costs	Labor Costs	Materials/Other Service Costs	Sales Tax Total	<b>Total Costs</b>	B/C
Maintenance, Water										
Meter Replacement Program										
	10/18/2021	2184277	8502 Fm 1960 E Irr 1	Automatic Meter (AMR) Replacement Program; AMR meter replacement. 1" meter	\$0.00	\$0.00	\$93.70	\$0.00	\$93.70	N
	10/18/2021	2186872	6931 Atascocita Rd	Automatic Meter (AMR) Replacement Program; AMR meter replacement, 1" meter.	\$0.00	\$0.00	\$93.70	\$0.00	\$93.70	N
	10/18/2021	2186881	7211 Atascocita Rd	Automatic Meter (AMR) Replacement Program; AMR meter replacement, 1" meter.	\$0.00	\$0.00	\$93.70	\$0.00	\$93.70	N
	10/19/2021	2227674	7706 Pinehurst Shadow Dr	Automatic Meter (AMR) Replacement Program; AMR meter replacement, 5/8" meter Meter # 86832645	\$0.00	\$0.00	\$86.70	\$0.00	\$86.70	N
				Meter Replacement Program Total	\$0.00	\$0.00	\$367.80	\$0.00	\$367.80	
				MW Total	\$0.00	\$0.00	\$367.80	\$0.00	\$367.80	
				Invoice Total	\$0.00	\$0.00	\$367.80	\$0.00	\$367.80	

#### HC 132 Pymts for 1/1/21 - 1/31/21

132   33   49   82   4   442   52   388   388   5     Total Payments   1800     CC   CC ACH   CC Instapay   IVR - CC   Web - Eck   Instapay - Eck   Bank ACH   IVR - Eck   Uscan   Ureceivables   Walk in     140   33   44   93   4   444   53   365   367   6     Total Payments   1760     CC   CC ACH   CC Instapay   IVR - CC   Web - Eck   Instapay - Eck   Bank ACH   IVR - Eck   Uscan   Ureceivables   Walk in     139   28   35   92   11   444   48   421   380   8     Total Payments   1843     Total Payments   1760     Total Payments   1860     Total Payments   1760     Total Payments						HC 132 Pymts	for 1/1/21 - 1/31/21				
Total Payments   1800	Web - CC		CC Instapay	IVR - CC		Instapay - Eck		IVR - Eck			Walk i
CC   CC ACH   CC Instapa   IVR - CC   Web - Eck   Instapay - Eck   Bank ACH   IVR - Eck   Uscan   Ureceivables   Walk in the stap   IVR - CC   Web - Eck   Instapay - Eck   Bank ACH   IVR - Eck   Uscan   Ureceivables   Walk in the stap   IVR - CC   Web - Eck   Instapay - Eck   Bank ACH   IVR - Eck   Uscan   Ureceivables   Walk in the stap   IVR - CC   Web - Eck   Instapay - Eck   Bank ACH   IVR - Eck   Uscan   Ureceivables   Walk in the stap   IVR - CC   Web - Eck   Instapay - Eck   Bank ACH   IVR - Eck   Uscan   Ureceivables   Walk in the stap   IVR - CC   Web - Eck   Instapay - Eck   Bank ACH   IVR - Eck   Uscan   Ureceivables   Walk in the stap   IVR - CC   Web - Eck   Instapay - Eck   Bank ACH   IVR - Eck   Uscan   Ureceivables   Walk in the stap   IVR - IVR	225	132	33	49	82	4	442	52	388	388	5
140   33						HC 132 Pymts	for 2/1/21 - 2/28/21		yments	1800	
Total Payments   1760	Web - CC	_	CC Instapay	IVR - CC	Web - Eck	Instapay - Eck	Bank ACH	IVR - Eck			
CC   CC   CC   CC   CC   CC   CC   C	211	140	33	44	93	4	444	53	365	367	6
139   28   35   92   11   444   48   421   380   8     Total Payments   1843     HC 132 Pymts for 4/1/21 - 4/30/21     CC   CC ACH   C Instapa   IVR - CC   Web - Eck   Instapay - Eck   Bank ACH   IVR - Eck   Uscan   Ureceivables   Walk in     138   30   36   87   4   449   47   336   373   6     Total Payments   1783     HC 132 Pymts for 5/1/21 - 5/31/21     CC   CC ACH   C Instapa   IVR - CC   Web - Eck   Instapay - Eck   Bank ACH   IVR - Eck   Uscan   Ureceivables   Walk in     140   34   39   89   8   456   55   377   371   9     Total Payments   1804     HC 132 Pymts for 6/1/21 - 6/30/21     CC   CC ACH   C Instapa   IVR - CC   Web - Eck   Instapay - Eck   Bank ACH   IVR - Eck   Uscan   Ureceivables   Walk in     149   30   46   85   7   450   50   381   353   5     Total Payments   1791     CC   CC ACH   C Instapa   IVR - CC   Web - Eck   Instapay - Eck   Bank ACH   IVR - Eck   Uscan   Ureceivables   Walk in     159   31   41   89   6   453   49   396   365     Total Payments   1821     CC   CC ACH   C Instapa   IVR - CC   Web - Eck   Instapay - Eck   Bank ACH   IVR - Eck   Uscan   Ureceivables     159   31   41   89   6   453   49   396   365     Total Payments   1821     CC   CC ACH   C Instapa   IVR - CC   Web - Eck   Instapay - Eck   Bank ACH   IVR - Eck   Uscan   Ureceivables     150   38   43   85   10   460   50   393   367     Total Payments   1827						HC 132 Pymts	for 3/1/21 - 3/31/21	Total Pa	yments	1760	
Total Payments   1843   HC 132 Pymts for 4/1/21 - 4/30/21   Total Payments   1843   HC 132 Pymts for 4/1/21 - 4/30/21   Total Payments   1843   Total Payments   1844   Total Payments   1844   Total Payments   1844   Total Payments   1845   Total Payments   1846   Total Payments   1846   Total Payments   1846   Total Payments   1847   Tota	Web - CC										
HC 132 Pymts for 4/1/21 - 4/30/21   HC 132 Pymts for 5/1/21 - 5/31/21   Total Payments	237	139	28	35	92	11	444	48	421	380	8
138   30   36   87   4   449   47   396   373   6   Total Payments   1783   HC 132 Pymts for \$f_1/21 - \$f_3/2/21						HC 132 Pymts	for 4/1/21 - 4/30/21		yments	1843	
Total Payments   1783   Total Payments   1783   HC 132 Pymts for 5/1/21 - 5/31/21   Total Payments   1783   HC 132 Pymts for 5/1/21 - 5/31/21   Total Payments   1804   HC 132 Pymts for 6/1/21 - 6/30/21   Total Payments   1804   HC 132 Pymts for 6/1/21 - 6/30/21   Total Payments   1804   HC 132 Pymts for 6/1/21 - 6/30/21   Total Payments   1804   HC 132 Pymts for 7/1/21 - 7/31/21   Total Payments   1791   HC 132 Pymts for 7/1/21 - 7/31/21   Total Payments   1791   HC 132 Pymts for 7/1/21 - 7/31/21   Total Payments   1791   HC 132 Pymts for 8/1/21 - 8/31/21   Total Payments   1821   HC 132 Pymts for 8/1/21 - 8/31/21   Total Payments   1821   HC 132 Pymts for 8/1/21 - 8/31/21   Total Payments   1821   Total Payments   Total Payments   1821	Web - CC	CC ACH	CC Instapay	IVR - CC	Web - Eck	Instapay - Eck	Bank ACH	IVR - Eck	Uscan	Ureceivables	Walk i
HC 132 Pymts for 5/1/21 - 5/31/21   San   Ureceivables   Walk in   140   34   39   89   8   4,56   55   377   371   9	217	138	30	36	87	4	449	47	396	373	6
140   34   39   89   8   456   55   377   371   9						HC 132 Pymts	for 5/1/21 - 5/31/21		yments	1783	
Total Payments   1804   HC 132 Pymts for 6/1/21 - 6/30/21   Total Payments   1804   HC 132 Pymts for 6/1/21 - 6/30/21   Total Payments   Total Payments   1804   HC 132 Pymts for 7/1/21 - 7/31/21   Total Payments   1791   HC 132 Pymts for 7/1/21 - 7/31/21   Total Payments   1791   HC 132 Pymts for 7/1/21 - 7/31/21   Total Payments   1804   Total Payments   1805   Total Payments   1805   Total Payments   1806   1509   31	Web - CC	CC ACH	CC Instapay	IVR - CC	Web - Eck	Instapay - Eck	Bank ACH	IVR - Eck	Uscan	Ureceivables	Walk in
HC 132 Pymts for 6/1/21 - 6/30/21  CC CC ACH C Instapa	226	140	34	39	89	8	456	55	377	371	9
149   30   46   85   7   450   50   381   353   5     Total Payments   1791     HC 132 Pymts for 7/1/21 - 7/31/21     CC   CC ACH   CC Instapa   IVR - CC   Web - Eck   Instapay - Eck   Bank ACH   IVR - Eck   Uscan   Ureceivables     159   31   41   89   6   453   49   396   365     HC 132 Pymts for 8/1/21 - 8/31/21     CC   CC ACH   CC Instapa   IVR - CC   Web - Eck   Instapay - Eck   Bank ACH   IVR - Eck   Uscan   Ureceivables     155   28   43   85   10   460   50   393   367     Total Payments   1817						HC 132 Pymts	for 6/1/21 - 6/30/21		yments	1804	
Total Payments   1791   HC 132 Pymts for 7/1/21 - 7/31/21   Total Payments   1791   HC 132 Pymts for 7/1/21 - 7/31/21   Total Payments   1791   CC   CC ACH   CC Instapay   IVR - CC   Web - Eck   Instapay - Eck   Bank ACH   IVR - Eck   Uscan   Ureceivables   1821   HC 132 Pymts for 8/1/21 - 8/31/21   Total Payments   1821   CC   CC ACH   CC Instapay   IVR - CC   Web - Eck   Instapay - Eck   Bank ACH   IVR - Eck   Uscan   Ureceivables   155   28   43   85   10   460   50   393   367   Total Payments   1817	Web - CC	CC ACH	CC Instapay			Instapay - Eck	Bank ACH	IVR - Eck		Ureceivables	Walk i
HC 132 Pymts for 7/1/21 - 7/31/21	235	149	30	46	85	7	450	50	381	353	5
159   31   41   89   6   453   49   396   365   Total Payments   1821   HC 132 Pymts for 8/1/21 - 8/31/21   CC   CC ACH   CC Instapay   IVR - CC   Web - Eck   Instapay - Eck   Bank ACH   IVR - Eck   Uscan   Ureceivables   155   28   43   85   10   460   50   393   367   Total Payments   1817	Web - CC	CC ACH	CC Instanay	IVP - CC					-		
HC 132 Pymts for 8/1/21 - 8/31/21  CC CC ACH CC Instapay IVR - CC Web - Eck Instapay - Eck Bank ACH IVR - Eck Uscan Ureceivables  155 28 43 85 10 460 50 393 367  Total Payments 1817	232		31								
155 28 43 85 10 460 50 393 367  Total Payments 1817					HC 1	32 Pymts for 8/1	1/21 - 8/31/21	Total Pa	yments	1821	
Total Payments 1817	Web - CC	CC ACH		IVR - CC					Uscan		
	226	155	28	43	85	10	460	50	393	367	
					HC 1	32 Pymts for 9/1	./21 - 9/30/21	Total Pa	yments	1817	
	Web - CC			IVR - CC	Web - Eck	Instapay - Eck		IVR - Eck	Uscan	Ureceivables	
163 48 47 99 8 462 49 374 358	246	163	48	47	99	8	462	49	374	358	
					HC 13	2 Pymts for 10/1	1/21 - 10/31/21	Total Pa	yments	1854	
Total Payments 1854 HC 132 Pymts for 10/1/21 - 10/31/21	Web - CC	CC ACH	CC Instapay	IVR - CC	Web - Eck	Instapay - Eck	Bank ACH	IVR - Eck	Uscan	Ureceivables	
HC 132 Pymts for 10/1/21 - 10/31/21	226	156	24	41	86	7	457	62	373	358	
	226 Web - CC	155	28 CC Instapay	43 IVR - CC	Web - Eck	Instapay - Eck 10 32 Pymts for 9/1	Bank ACH 460 2/21 - 9/30/21 Bank ACH	50 Total Pa	393 yments Uscan	367 Ureceivab	1817
					HC 13:	2 Pymts for 10/1	1/21 - 10/31/21	Total Pa	yments	1854	
	Web - CC	CC ACH	CC Instanay	IVR - CC				IVR - Eck	Uscan	Ureceivables	
HC 132 Pymts for 10/1/21 - 10/31/21											
HC 132 Pymts for 10/1/21 - 10/31/21  CC CC ACH CC Instapa IVR - CC Web - Eck Instapay - Eck Bank ACH IVR - Eck Uscan Ureceivables					•						
HC 132 Pymts for 10/1/21 - 10/31/21  CC CC ACH CC Instapay IVR - CC Web - Eck Instapay - Eck Bank ACH IVR - Eck Uscan Ureceivables  156 24 41 86 7 457 62 373 358		Customers Customer	set up for re used the scar	curring draft code on bill	with their co to make a p	ayment with cr	edit card	Total Pa	yments	1790	
HC 132 Pymts for 10/1/21 - 10/31/21  CC CC ACH   C Instapa   IVR - CC   Web - Eck   Instapay - Eck   Bank ACH   IVR - Eck   Uscan   Ureceivables   156   24   41   86   7   457   62   373   358  Total Payments   1790  E = Customer made a credit card payment online   Customers set up for recurring draft with their credit card   pay = Customer used the scan code on bill to make a payment with credit card		Customer :	made a payr used the scar	nent by chec code on bill	k online to make a p	payment with ch	neck				
HC 132 Pymts for 10/1/21 - 10/31/21  CC CC ACH   CC Instapa   IVR - CC   Web - Eck   Instapay - Eck   Bank ACH   IVR - Eck   Uscan   Ureceivables   156   24   41   86   7   457   62   373   358  Total Payments   1790  E = Customer made a credit card payment online   Customer set up for recurring draft with their credit card   pay = Customer used the scan code on bill to make a payment with credit card   Eck - Customer made a payment by phone   Eck - Customer used the scan code on bill to make a payment with check	IVR - Eck = Uscan =	Customer Customer	made a payr mailed in pa	nent by chec yment to PO	k by phone Box on rem	it stub					
HC 132 Pymts for 10/1/21 - 10/31/21  CC CC ACH   CC Instapa   IVR - CC   Web - Eck   Instapay - Eck   Bank ACH   IVR - Eck   Uscan   Ureceivables   156   24   41   86   7   457   62   373   358  Total Payments   1790  C	Ureceivables Walk-in =					ik and it is a wire s and made pay	e transfer ment with check, o	ashiers check	or money	order	

15 Nov 2021 12:02:32PM CST

# Go Green! Think before you print.

Sched#	District	Asset ID	Asset Description	Asset Address	<b>Activity Code</b>		Interval	<b>Last Comp</b>	<b>Next Sched</b>
	HC132	HC132-LS1	Station # 1	8411 Fm 1960 Rd E		Cellular Communications Monthly Service Fee	1-M	11/9/2021	12/1/2021
	HC132	HC132-LS1	Harris County MUD # 132 - Lift Station # 1	Rd E		Load Test PM (Mechanical) must verify	1-M	10/29/2021	12/1/2021
	HC132	HC132-LS1	Harris County MUD # 132 - Lift Station # 1	Rd E		Lift Station Cleanup	1-M	10/20/2021	12/1/2021
	HC132	HC132-LS2	Harris County MUD # 132 - Lift Station # 2	Pt		One Month Generator Load Test PM (Mechanical) must verify	1-M	10/28/2021	12/1/2021
	HC132	HC132-LS3	Harris County MUD # 132 - Lift Station # 3	21310 Atascocita Point Dr		One Month Generator Load Test PM (Mechanical) must verify	1-M	10/28/2021	12/1/2021
	HC132	HC132-WP1	Harris County MUD # 132 - Water Plant # 1	8502 Rebawood Dr		Cellular Communications Monthly Service Fee	1-M	11/9/2021	12/1/2021
	HC132	HC132-WP1	Harris County MUD # 132 - Water Plant # 1	8502 Rebawood Dr	PM1MGENLD	One Month Generator Load Test PM (Mechanical) must verify	1-M	10/28/2021	12/1/2021
	HC132	HC132-WP2	Harris County MUD # 132 - Water Plant # 2	19441 W Lake Houston Pkwy		One Month Generator Load Test PM (Mechanical) must verify	1-M	10/27/2021	12/1/2021
<u>1394</u>	HC132	HC132-LS1	Harris County MUD # 132 - Lift Station # 1	8411 Fm 1960 Rd E	PM3MADLR	Three Month Communication & Alarm System PM (Electrical)	3-M	8/31/2021	2/1/2022
<u>5069</u>	HC132	HC132-LS1	Harris County MUD # 132 - Lift Station # 1	8411 Fm 1960 Rd E		Annual Transfer Switch PM (Electrical) must verify work type	12-M	2/7/2020	2/1/2022
6285	HC132	HC132-LS1	Harris County MUD # 132 - Lift Station # 1	8411 Fm 1960 Rd E	PM6MMCKLV	Six Month Check Valve PM (Mechanical) must verify work type	6-M	8/16/2021	2/1/2022
	HC132	HC132-LS1	Harris County MUD # 132 - Lift Station # 1	Rd E	PMLSCLEAN	Lift Station Cleanup	6-M	8/30/2021	2/1/2022
	HC132	HC132-LS2	Station # 2	7603 Kings River Pt	PM3MADLR	Three Month Communication & Alarm System PM (Electrical)	3-M	8/31/2021	2/1/2022
	HC132	HC132-LS2	Station # 2	7603 Kings River Pt		Six Month Check Valve PM (Mechanical) must verify work type	6-M	8/16/2021	2/1/2022
	HC132	HC132-LS2	Harris County MUD # 132 - Lift Station # 2	Pt		Annual Transfer Switch PM (Electrical) must verify work type	12-M	3/12/2021	2/1/2022
5071	HC132	HC132-LS3	Harris County MUD # 132 - Lift Station # 3	21310 Atascocita Point Dr	PM1YTRSW	Annual Transfer Switch PM (Electrical) must verify work type	12-M	3/12/2021	2/1/2022

15 Nov 2021 12:02:32PM CST

# Go Green! Think before you print.

Sched#	District	Asset ID	Asset Description	Asset Address	<b>Activity Code</b>	Activity Description	Interval	<b>Last Comp</b>	<b>Next Sched</b>
	HC132	HC132-LS3	Station # 3	21310 Atascocita Point Dr	PM3MADLR	Three Month Communication & Alarm System PM (Electrical)	3-M	8/16/2021	2/1/2022
	HC132	HC132-WP1	Harris County MUD # 132 - Water Plant # 1	8502 Rebawood Dr	PM3MCL2SY S	Three Month CL2 System PM (Chlorination) must verify	3-M		2/1/2022
<u>7700</u>	HC132	HC132-WP1	Harris County MUD # 132 - Water Plant # 1	8502 Rebawood Dr	PM3MCL2SY S	Three Month CL2 System PM (Chlorination) must verify	3-M		2/1/2022
	HC132	HC132-WP1	Harris County MUD # 132 - Water Plant # 1	8502 Rebawood Dr	PM3MADLR	Three Month Communication & Alarm System PM (Electrical)	3-M	8/31/2021	2/1/2022
	HC132	HC132-WP1	Harris County MUD # 132 - Water Plant # 1	8502 Rebawood Dr		Annual Transfer Switch PM (Electrical) must verify work type	12-M	3/12/2021	2/1/2022
	HC132	HC132-WP2	Harris County MUD # 132 - Water Plant # 2	19441 W Lake Houston Pkwy	PM1YTRSW	Annual Transfer Switch PM (Electrical) must verify work type	12-M	3/12/2021	2/1/2022
	HC132	HC132-WP2	Harris County MUD # 132 - Water Plant # 2	19441 W Lake Houston Pkwy	PM3MADLR	Three Month Communication & Alarm System PM (Electrical)	3-M	8/13/2021	2/1/2022
<u>3645</u>	HC132	HC132-LS1	Harris County MUD # 132 - Lift Station # 1	8411 Fm 1960 Rd E	PM1YGNLDE L	Annual Generator Electrical Load Test for a	12-M	3/25/2020	3/1/2022
	HC132	HC132-LS1	Station # 1	8411 Fm 1960 Rd E		Annual Submersible Pump PM (Mechanical) must verify work type	12-M	4/14/2021	3/1/2022
2440	HC132	HC132-LS1	Harris County MUD # 132 - Lift Station # 1	8411 Fm 1960 Rd E	PM6MMECHL	Six Month Mechanical Lubrication PM (Mechanical)	6-M	5/26/2021	3/1/2022
<u>3635</u>	HC132	HC132-LS1	Harris County MUD # 132 - Lift Station # 1	8411 Fm 1960 Rd E	PM1YMCHL	Annual Mechanical Lubrication PM (Mechanical)	12-M	5/26/2021	3/1/2022
<u>3646</u>	HC132	HC132-LS2	Harris County MUD # 132 - Lift Station # 2	Pt	L	Annual Generator Electrical Load Test for a	12-M	3/30/2021	3/1/2022
	HC132	HC132-LS2	Station # 2	7603 Kings River Pt		Annual Submersible Pump PM (Mechanical) must verify work type	12-M	3/15/2021	3/1/2022
	HC132	HC132-LS2	Harris County MUD # 132 - Lift Station # 2	Pt		Six Month Mechanical Lubrication PM (Mechanical)	6-M	9/10/2021	3/1/2022
	HC132	HC132-LS2	Harris County MUD # 132 - Lift Station # 2	Pt	PM1YMCHL	Annual Mechanical Lubrication PM (Mechanical)	12-M	3/24/2021	3/1/2022
2442	HC132	HC132-LS3	Harris County MUD # 132 - Lift Station # 3	21310 Atascocita Point Dr	PM6MMECHL	Six Month Mechanical Lubrication PM (Mechanical)	6-M	9/9/2021	3/1/2022

# HC132 - InfraSMART (Scheduled Maintenance Asset Reliability Tracker)

Go Green! Think before you print.

Sched#	District	Asset ID	Asset Description	Asset Address	<b>Activity Code</b>	Activity Description	Interval	Last Comp	Next Sched
	HC132	HC132-LS3	Harris County MUD # 132 - Lift			Annual Generator	12-M	3/30/2021	3/1/2022
0011	110102	110102 200	Station # 3	Point Dr		Electrical Load Test for a		0,00,2021	0/1/2022
3637	HC132	HC132-LS3		21310 Atascocita	PM1YMCHL	Annual Mechanical	12-M	3/24/2021	3/1/2022
			Station # 3	Point Dr		Lubrication PM		0,2,,202	
						(Mechanical)			
3118	HC132	HC132-LS3	Harris County MUD # 132 - Lift	21310 Atascocita	PM1YSUBPM	Annual Submersible	12-M	3/15/2021	3/1/2022
			Station # 3	Point Dr		Pump PM (Mechanical)			
						must verify work type			
<u>3638</u>	HC132	HC132-WP1	Harris County MUD # 132 -	8502 Rebawood	PM1YMCHL	Annual Mechanical	12-M	3/23/2021	3/1/2022
			Water Plant # 1	Dr		Lubrication PM			
						(Mechanical)			
<u>3649</u>	HC132	HC132-WP1	Harris County MUD # 132 -	8502 Rebawood		Annual Generator	12-M	3/29/2021	3/1/2022
			Water Plant # 1	Dr		Electrical Load Test for a			
<u>4938</u>	HC132	HC132-WP1	Harris County MUD # 132 -	8502 Rebawood	PM6MMECHL	Six Month Mechanical	6-M	9/14/2021	3/1/2022
			Water Plant # 1	Dr		Lubrication PM			
						(Mechanical)			
4939	HC132	HC132-WP2	Harris County MUD # 132 -	19441 W Lake	PM6MMECHL	Six Month Mechanical	6-M	9/21/2021	3/1/2022
			Water Plant # 2	Houston Pkwy		Lubrication PM			
	110100	11010011100	11 1 0 1 1115 11 100	10111111	5140/610 55	(Mechanical)	10.11	0/00/0004	0///0000
<u>3651</u>	HC132	HC132-WP2	Harris County MUD # 132 -	19441 W Lake		Annual Generator	12-M	3/26/2021	3/1/2022
0000	110400	110400 M/D0	Water Plant # 2	Houston Pkwy	L	Electrical Load Test for a	40.14	0/00/0004	0/4/0000
3639	HC132	HC132-WP2	Harris County MUD # 132 -	19441 W Lake	PM1YMCHL	Annual Mechanical	12-M	3/23/2021	3/1/2022
			Water Plant # 2	Houston Pkwy		Lubrication PM			
2404	HC132	HC132-LS1	Harris County MUD # 132 - Lift	0444 Fm 4000	PM1YESCN	(Mechanical) Annual Electrical System	12-M	4/15/2021	4/1/2022
3101	HC132	HC132-LS1	Station # 1	Rd E		& MCC PM (Electrical)	12-IVI	4/15/2021	4/1/2022
2102	HC132	HC132-LS2	Harris County MUD # 132 - Lift	7602 Kinga Piyar		Annual Electrical System	12-M	4/2/2021	4/1/2022
3102	110132	110132-L32	Station # 2	Pt	FINITIESCIN	& MCC PM (Electrical)	12-101	4/2/2021	4/1/2022
7058	HC132	HC132-LS2	Harris County MUD # 132 - Lift	7603 Kings River	PMLSCLEAN	Lift Station Cleanup	6-M	11/2/2021	4/1/2022
7000	110102	110102 202	Station # 2	Pt	MEGOLEAN	Lint Station Sicarrap	O IVI	11/2/2021	4/1/2022
7059	HC132	HC132-LS3		21310 Atascocita	PMLSCLEAN	Lift Station Cleanup	6-M	11/2/2021	4/1/2022
1000	110102	110102 200	Station # 3	Point Dr	i iii EGGEE, ii t	Zin Granon Groanap	·	11/2/2021	17 172022
			Ctation ii o	0					
3103	HC132	HC132-LS3	Harris County MUD # 132 - Lift	21310 Atascocita	PM1YESCN	Annual Electrical System	12-M	4/2/2021	4/1/2022
			Station # 3	Point Dr		& MCC PM (Electrical)			
3104	HC132	HC132-WP1	Harris County MUD # 132 -	8502 Rebawood	PM1YESCN	Annual Electrical System	12-M	4/13/2021	4/1/2022
			Water Plant # 1	Dr		& MCC PM (Electrical)			
3291	HC132	HC132-WP1	Harris County MUD # 132 -	8502 Rebawood	PM1YCHMFD	Annual Chemical Feed	12-M	5/4/2021	4/1/2022
			Water Plant # 1	Dr		System PM			
						(Chlorination) must verify			
3105	HC132	HC132-WP2	Harris County MUD # 132 -	19441 W Lake	PM1YESCN	Annual Electrical System	12-M	4/14/2021	4/1/2022
			Water Plant # 2	Houston Pkwy		& MCC PM (Electrical)			
3292	HC132	HC132-WP2	Harris County MUD # 132 -	19441 W Lake	PM1YCHMFD	Annual Chemical Feed	12-M	5/4/2021	4/1/2022
			Water Plant # 2	Houston Pkwy		System PM			
						(Chlorination) must verify			

Harris County Municipal Ut	ility Distric	ct No. 132
DISPOSITION	NUMBER OF CALLS	PERCENTAGE
Adjustment Requests	0	0.00%
Billing Inquiries	24	16.33%
Call Back no Answer	0	0.00%
COVID19	0	0.00%
Current Resident/Pulled Meter	0	0.00%
Delinquency	8	5.44%
Do Not Select	32	21.77%
Escalation	1	0.68%
General Account Inquiries	32	21.77%
High Consumption	2	1.36%
IVR/AVR Payment Inquiries	0	0.00%
Misapplied Payment	0	0.00%
Miscellaneous	4	2.72%
MVI	15	10.20%
MVI/MVO	5	3.40%
MVO	6	4.08%
New Service	9	6.12%
No Water	1	0.68%
Outbound call to Area Manager/ Other De	0	0.00%
Password Reset	0	0.00%
Payment Plan	0	0.00%
Policy Dispute	0	0.00%
Reread	1	0.68%
Service Outages/Leaks	3	2.04%
Smart Meter Inquiries	1	0.68%
Tax Assessor	2	1.36%
Trash Inquiry	0	0.00%
Water Quality Concern	1	0.68%

Sample	PWSID	PWS Name	Sample Site	County	Collection	Collection	Collector	Analysis	System	Sample	Source	Chlorine	Total	E. coli
ID	PWSID	PWS Name	Sample Site	County	Date	Time	Collector	Time	Type	Туре	Source	mg/L	Coliform	E. COII
10210467	1010616	HC MUD 132	7722 Twelth Fairway	Harris	10/05/21	11:08	RD	16:00	Public	Distribution	Well	2.06	not found	not found
10210468	1010616	HC MUD 132	20327 Sunny Shore	Harris	10/05/21	11:15	RD	16:00	Public	Distribution	Well	1.76	not found	not found
10210469	1010616	HC MUD 132	20335 Atascocita Shores	Harris	10/05/21	11:23	RD	16:00	Public	Distribution	Well	2.12	not found	not found
10210470	1010616	HC MUD 132	8726 Timberview	Harris	10/05/21	11:30	RD	16:00	Public	Distribution	Well	1.53	not found	not found
10210471	1010616	HC MUD 132	19519 Nehoc	Harris	10/05/21	11:37	RD	16:00	Public	Distribution	Well	1.60	not found	not found
10211778	1010616	HC MUD 132	7722 Twelfth Fairway	Harris	10/14/21	10:19	AH	15:45	Public	Distribution	Well	3.00	not found	not found
10211779	1010616	HC MUD 132	Woods on Fairway 16	Harris	10/14/21	10:29	AH	15:45	Public	Distribution	Well	2.60	not found	not found
10211780	1010616	HC MUD 132	19603 Gamble Oak	Harris	10/14/21	10:39	AH	15:45	Public	Distribution	Well	2.80	not found	not found
10211781	1010616	HC MUD 132	19619 Autumn Creek	Harris	10/14/21	10:45	AH	15:45	Public	Distribution	Well	2.50	not found	not found
10211790	1010616	HC MUD 132	7068 FM 1960 24 Fitness	Harris	10/14/21	11:45	AH	15:45	Public	Distribution	Well	2.80	not found	not found

# Harris County Municipal Utility District No. 132

1301 McKinney, Suite 5100 Houston, Texas 77010-3095

November 18, 2021

KRP, LP Walters Wedding Estates 1851 Turbeville Road Hickory Creek, Texas 75065 Attention: Amanda Beam abeam@waltersweddingestates.com

Lifetime Fitness 20515 W. Lake Houston Parkway Humble, Texas Attention: Reggie Lewis Rlewis4@lt.life Atascocita Golf Course 20114 Pinehurst Drive Humble, TX 77346 Attention: Kenneth C. Kirchhofer Ken@atascocitagolfclub.com

Re: Sinkhole on Your Sanitary Sewer Line

#### Gentlemen:

The Board of Directors of Harris County Municipal Utility District No. 132 (the "District") has become aware of a sinkhole indicating a break in the private sanitary sewer line serving your properties. This break is causing sand and debris to enter the District's sanitary sewer system and could cause significant damage to the District's facilities.

The District asks that you have the line repaired within 60 days. Please note that the District has the right to terminate your water service under its rate order should the repair not be made.

If you wish to address the Board concerning this matter, you may communicate to the Board in writing by sending a letter or email to our paralegal, <a href="mailto:jane.maher@nortonrosefulbright.com">jane.maher@nortonrosefulbright.com</a>, or attend the next Board meeting on December 16, 2021 at 3 p.m., which will be held by videoconference. You may check our website found at www.hcmud132.com for the agenda and directions on how to join the meeting.

Very truly yours,

Tim Stine, President



# **ENGINEER'S REPORT**

**Date:** November 18, 2021

**To:** Harris County MUD No. 132 Board of Directors

From: Nicholas N. Bailey, P.E.

BGE, Inc.

9. Approve Engineer's Report:

a. Annual Tank Evaluations: Update

Tank	Next	Age/Last	Comments
	Evaluation	Recoat	
WP2 welded GST	N/A	2011/2021	2021: Full rehab currently underway.
WP1 HPT1	July-22	1997/2018	2021: Exterior and interior. Good overall condition.
WP1 HPT3	July-22	2010/2018	2021: Exterior and interior. Good overall condition.
WP1 bolted GST	July-22	1996/2018	2021: Exterior and interior. Fair overall condition.
WP2 HPT1	Oct-21	2014/2014	2020: Exterior and interior. Fair overall condition. No corrective action recommended at this time.
WP1 HPT2	N/A	1998/2021	2021: Full rehab currently underway.
WP2 bolted GST	Sep-21	1994/Unknown	2020: Overall fair exterior condition with mild corrosion present. Exterior inspection only.
WP1 welded GST	Sep-21	2010/2010	2020: Exterior only. Fair overall condition.
WP2 HPT2	May-22	2019	2021: Exterior and interior: Good overall condition.

We performed additional tank inspections this fall and are preparing the evaluation reports.

b. Capital Improvement Projects:

A schedule for the current projects is attached.

Engineer's Report Harris County MUD No. 132 November 18, 2021 Page 2 of 4

# i. Waterline Replacement, Phase 2: ACTION ITEM

The contractor, Android Construction Services, LLC, continues waterline installation on the project. We are presenting and recommending payment of Pay Estimate No. 7 in the amount of \$74,898.46 to Android Construction Services, LLC (copy attached). We are also presenting and recommending approval of Change Order No. 3 in the amount of \$20,355.65 for cost increases for the remaining 6" PVC pipe and additional project materials.

The scope of Phase 2 includes replacement of the waterlines in the Pinehurst of Atascocita Sect 2, Atascocita Villas Sect 1, Club Point at Pinehurst of Atascocita Sect 3, and Atascocita Shores Section 2 platted subdivision sections.

# ii. Waterline Replacement, Phase 3: Update

We have final approval now from Harris County on the construction plans, and we are awaiting final approval from City of Houston. The scope of Phase 3 includes Pinehurst of Atascocita Section 1, Pinehurst of Atascocita Section 9, and Golf Villas of Atascocita (Pinehurst of Atascocita Section 3, Reserve A).

# iii. Rehabilitation of Lift Station Nos. 2 and 3: Update

The contractor, T. Gray Utility & Rehab, has completed work at Lift Station No. 3 and is still waiting on material to arrive to proceed with Lift Station No. 2, which they expect to receive by the end of the month. We do not have a pay estimate to present at today's meeting.

# iv. Rehabilitation of Water Plant Facilities: ACTION ITEM

The contractor, D&M Tank, LLC, has begun work on the project. We are presenting and recommending payment of Pay Estimate No. 1 in the amount of \$45,135.00 to D&M Tank, LLC (copy attached).

The scope of the project includes rehabilitation of the Welded Ground Storage Tank (GST) at Water Plant No. 2 (WP2) and the Hydropneumatic Tank No. 2 (HPT2) at Water Plant No. 1 (WP1).

Engineer's Report Harris County MUD No. 132 November 18, 2021 Page 3 of 4

# v. Kings River Road Drainage: Update

We continue with design on the lowering of the roadside ditch on the south side of Kings River Road, which will help facilitate drainage in the areas behind the houses on the east side of Kings Crown Ct. The construction plans will need to be approved and permitted through Harris County, as the proposed work will be located within the county road ROW.

# vi. Point Holes 8 and 9 Drainage Improvements: Update

The project as currently designed involves drainage improvements with swales (no pipe) across Point Holes 8 and 9, which will help take flow out of the Sunny Shores drainage system. We have continued discussions with the golf course staff regarding the provisions in the draft easement agreement. We have passed on feedback from the MUD board at last month's meeting that the MUD would be willing to reimburse the golf course for actual cost of sod installation up to \$10,500. They have provided three proposed haul locations for the fill, which are shown on an attached exhibit.

# Additional Drainage Areas: Update

Below is our list of areas of potential drainage improvements:

1. Drainage Channel Outfall to Atascocita Shores – We remain concerned about the area of the drainage channel between the bulkhead/weir and the outfall at Atascocita Shores Drive, especially in light of the recent fill that has been placed on the adjacent parcel to its south. There are a number of areas where a significant amount of dirt and silt have built up, which impedes the drainage capabilities of the channel and reduces the amount of storage capacity in the channel during large rainfall events. I will keep an eye out for partnership programs with Harris County. Under the redistricting plan, HCMUD132 and the Atascocita area will now be under Precinct 3.

#### c. AWIA 2018 Requirements: ACTION ITEM

We are presenting today a copy of the Emergency Response Plan (ERP), which we prepared in accordance with the AWIA 2018 requirements. We are requesting that the board approve the ERP and authorize us to certify completion to the EPA. The deadline for such certification is December 31, 2021.

Engineer's Report Harris County MUD No. 132 November 18, 2021 Page 4 of 4

d. Atascocita Joint Operations Board: Update

The board met on Tuesday. They will soon be bidding the WWTP rehabilitation work.

- e. Development Plan Reviews: No Update
- f. Review and Authorize Capacity Commitments: No Update

# **ACTION ITEMS:**

- 1. Approve Pay Estimate No. 7 to Android Construction Services, LLC for the Waterline Replacement, Phase 2.
- 2. Approve Change Order No. 3 with Android Construction Services, LLC for the Waterline Replacement, Phase 2.
- 3. Approve Pay Estimate No. 1 to D&M Tank, LLC for the Water Plant 1 and 2 Rehabilitation.
- 4. Approve Emergency Response Plan and authorize certification of completion to EPA.



November 3, 2021

Harris County MUD No. 132 c/o Myrtle Cruz Inc 3401 Louisiana Street, Suite 400 Houston, Texas 77002

Attention: Karrie Kay

Re: Pay Estimate No. 7
Harris County MUD 132
Waterline Replacement Phase 2
BGE Job No. 7587-00

Dear Ms. Kay:

Enclosed herewith is Pay Estimate No. 7 from Android Construction Services, LLC for work performed on the referenced project for the period indicated. I have reviewed the quantities completed and submitted for payment, and recommend that this estimate be processed for payment. The enclosed estimate is for your further handling and processing.

Should you have any questions regarding this pay estimate, please contact me at 281-558-8700.

Sincerely,

Gary L. Goessler, PE

Project Manager, Construction Management

TBPE Registration No. F-1046

 cc: Joe Gordin – Android Construction Services, LLC Kathleen Ellison – Norton Rose Fulbright US LLP Jane Maher – Norton Rose Fulbright US LLP Nick Bailey, PE – BGE Kyle Adams, PE – BGE

#### Waterline Replacement Phase 2

Owner:

Harris County MUD No. 132

c/o Myrtle Cruz Inc

3401 Louisiana Street, Suite 400

Houston, Texas 77002

Attention:	Wei	ndi Devita
Pay Estimate No.	7	
Original Contract Amount:	\$	1,875,397.00
Change Orders:	\$	28,635.00
Current Contract Amount:	\$	1,904,032.00
Completed to Date:	\$	1,175,168.00
Retainage 10%	\$	117,516.80
Balance:	\$	1,057,651.20
Less Previous Payments:	\$	(1,137,452.28)
Materials on Hand from PE1 Materials on Hand from PE5 Less Materials on Hand:	\$ \$ \$	329,824.00 188,367.44 (363,491.90)
Current Payment Due:	\$	74,898.46

Contractor: Android Construction Services, LLC

16195 S Hwy 288 Angleton, Texas 77515

Attention:

Joe Gordin

BGE Job No.

7587-00

Estimate Period:

10/01/21 - 10/31/21

Contract Date:

March 29, 2021

Notice to Proceed:

April 12, 2021

Contract Time:

210 Calendar Days

Time Charged:

203 Calendar Days

Requested Time Extensions:

27 Calendar Days

Approved Extensions:

co Calcinda Days

0 Calendar Days

Time Remaining:

7 Calendar Days

Recommended for Approval:

11/3/21

Gary L. Goessler, PE
Project Manager, Construction Management
TBPE Registration No. F-1046

# Harris County MUD No. 132

# **CHANGE ORDER**

			Number Th
PROJECT:	WATERLINE REPLACEMENT PHASE 2	DATE:	November 3, 2021
OWNER:	HARRIS COUNTY MUD NO. 132 c/o Norton Rose Fulbright US LLP 1301 McKinney, Suite 5100 Houston, Texas 77010		
	ATTENTION; TIM STINE		
CONTRACTOR:	Android Construction Services, LLC Attention: Joe Gordin	Engineer:	BGE, INC. Job No. 7587-00
Contractor is dire	ected to make the following changes in the Con	tract Documents:	
Change in Control Original Contract	Price	Change in Col Original Contra 210 Calendar I	act Time
Change in Control Original Contract S 1,875.3	97,00	Original Contra 210 Calendar I	act Time Days
Net Changes fro	Price	Original Contra 210 Calendar I	act Time Days  rom Previous Change Orders
Change in Control Original Contract S 1,875.3 Net Changes fro S 28.6 Contract Price I	m Previous Change Orders 35.00  Prior to This CO	Original Contra 210 Calendar I Net Changes f 0 Calendar Da	rom Previous Change Orders ys
Change in Control Original Contract S 1,875.3  Net Changes fro S 28.6  Contract Price I S 1,904,0  Net Increase (De	m Previous Change Orders 35.00  Prior to This CO	Original Contra 210 Calendar I Net Changes f 0 Calendar Da Contract Time 210 Calendar I	act Time Days  From Previous Change Orders  ys  e Prior to This CO  Days  Decrease) of This CO
Change in Control Original Contract S 1,875.3  Net Changes fro S 28.6  Contract Price I S 1,904,0  Net Increase (De S 20.3	Price 97.00  m Previous Change Orders 35.00  Prior to This CO 32.00  ecrease) of This CO 55.65	Original Contra 210 Calendar I Net Changes f 0 Calendar Da Contract Time 210 Calendar I Net Increase ( 0 Calendar Da	act Time Days  From Previous Change Orders  ys  e Prior to This CO Days  Decrease) of This CO  ys
Change in Control Original Contract \$ 1,875.3  Net Changes fro \$ 28.6  Contract Price I \$ 1,904.0  Net Increase (De \$ 20.3  Contract Price I \$ 1,924.3	m Previous Change Orders 35.00  Prior to This CO 32.00  Perease) of This CO 55.65  Vith All Approved Change Orders 87.65  Approved:	Original Contract Time 210 Calendar I  Net Changes f 0 Calendar Da  Contract Time 210 Calendar I  Net Increase ( 0 Calendar Da  Contract Time	act Time Days  From Previous Change Orders  ys  e Prior to This CO Days  Decrease) of This CO  ys
Change in Control Original Contract S 1,875.3  Net Changes fro S 28.6  Contract Price I S 1,904,0  Net Increase (De S 20.3  Contract Price V S 1,924.3	Price 97.00  m Previous Change Orders 35.00  Prior to This CO 32.00  Prior to This CO 55.65  With All Approved Change Orders 87.65  Approved:  By:	Original Contra 210 Calendar I  Net Changes f 0 Calendar Da  Contract Time 210 Calendar I  Net Increase ( 0 Calendar Da  Contract Time 210 Calendar Da	rom Previous Change Orders ys e Prior to This CO Days  Decrease) of This CO ys e With All Approved Change Orders Days

TBPF. Registration No. F-1046

Harris County MUD No. 132 Waterline Replacement Phase 2 BGE Job No. 7587-00 CO3-Summary

<u>ltem</u>	Quantity	<u>Unit</u>		Unit Cost	<u>Total</u>
ADD:					
Cost Increase for Remaining 6" Pipe	1.00	LS	\$	8,760.00	\$ 8,760.00
Additional Mega-Lugs and Sleeves	1.00	LS	\$	11,595.65	\$ 11,595.65
***************************************	GRA	ND TOT	ΓAL:		\$ 20,355.65

# **CERTIFICATE OF INTERESTED PARTIES FORM 1295** 1 of 1 OFFICE USE ONLY Complete Nos. 1 - 4 and 6 if there are interested parties. Complete Nos. 1, 2, 3, 5, and 6 if there are no interested parties. **CERTIFICATION OF FILING** Name of business entity filing form, and the city, state and country of the business entity's place Certificate Number: of business. 2021-820403 Android Construction Services, LLC ANGLETON, TX United States Date Filed: 11/04/2021 Name of governmental entity or state agency that is a party to the contract for which the form is being filed. Date Acknowledged: Harris County Municipal Utility District No. 132 Provide the identification number used by the governmental entity or state agency to track or identify the contract, and provide a description of the services, goods, or other property to be provided under the contract. ID #7587-00 Water Line Replacement Phase 2 - Change Order No. 3 - Cost Increase for remaining 6" Pipe and Additional Materials Mega-Lugs & Sleeves for Successful Completion of the Project Nature of interest (check applicable) Name of Interested Party City, State, Country (place of business) Controlling Intermediary Android Construction Services LLC Angleton, TX United States 5 Check only if there is NO Interested Party. **6 UNSWORN DECLARATION** and my date of birth is February 12, 1960 My name is \_\_\_\_ Monique Gordin My address is \_\_\_\_\_ 16195 S Hwy 288 B USA 77515 Angleton (city) (zip code) (country) I declare under penalty of perjury that the foregoing is true and correct. Texas on the 4th day of November, 20 21. Executed in Brazoria \_\_\_\_County, State of \_ (month) (vear)

Forms provided by Texas Ethics Commission

www.ethics.state.tx.us

Version V1.1.191b5cdc

erized agent of contracting business entity

(Declarant)



November 4, 2021

Harris County MUD No. 132 c/o Myrtle Cruz Inc 3401 Louisiana Street, Suite 400 Houston, Texas 77002

Attention: Karrie Kay

Re: Pay Estimate No. 1
Harris County MUD 132
Water Plant 1 and 2 Rehabilitation
BGE Job No. 8955-00

Dear Ms. Kay:

Enclosed herewith is Pay Estimate No. 1 from D&M Tank LLC for work performed on the referenced project for the period indicated. I have reviewed the quantities completed and submitted for payment, and recommend that this estimate be processed for payment. The enclosed estimate is for your further handling and processing.

Should you have any questions regarding this pay estimate, please contact me at 281-558-8700.

Sincerely,

Gary L. Goessler, PE

Project Manager, Construction Management

TBPE Registration No. F-1046

cc: Mario Vela Jr - D&M Tank LLC
Mario Vela - D&M Tank LLC
Kathleen Ellison - Norton Rose Fulbright US LLP
Jane Maher - Norton Rose Fulbright US LLP
Nick Bailey, PE - BGE
Kyle Adams, PE - BGE
Aaron Orozco, PE - BGE

 $G:\TXH\Projects\Districts\HCMUD132\B955-00-WP1_2\_Rehab\PW\03\_Constr\07\_Pay\_Est\PE1\_docx$ 

# Water Plant 1 and 2 Rehabilitation

D&M Tank LLC 6901 Mansfield Cardinal Road

Contractor:

Kennedale, Texas 76060

Attention: Mario Vela Jr.

Harris County MUD No. 132	c/o Myrtte Cruz Inc	3401 Louisiana Street, Suite 400	Houston, Texas 77002
Owner:			

76	,
×	í
Karrio	2
Attention:	

Pay Estimate No.	•		BGE Job No.	8955-00
Original Contract Amount:	₩.	257,880,00	Estimate Period:	10/18/21 - 10/31/21
Change Orders:	49	(can)	Contract Date:	Octber 6, 2021
Current Contract Amount:	69	257,880.00	Notice to Proceed:	October 18, 2021
Completed to Date:	69	50,150.00	Contract Time:	180 Calenda
Retainage 10%	69	5,015.00	Time Charged:	14 Calenda
Balance:	€9	45,135.00	Approved Extensions:	0 Calenda
Less Previous Payments:	€9	ž.	Time Remaining:	166 Calenda
Current Payment Due:	69	45,135.00		

180 Calendar Days

14 Calendar Days

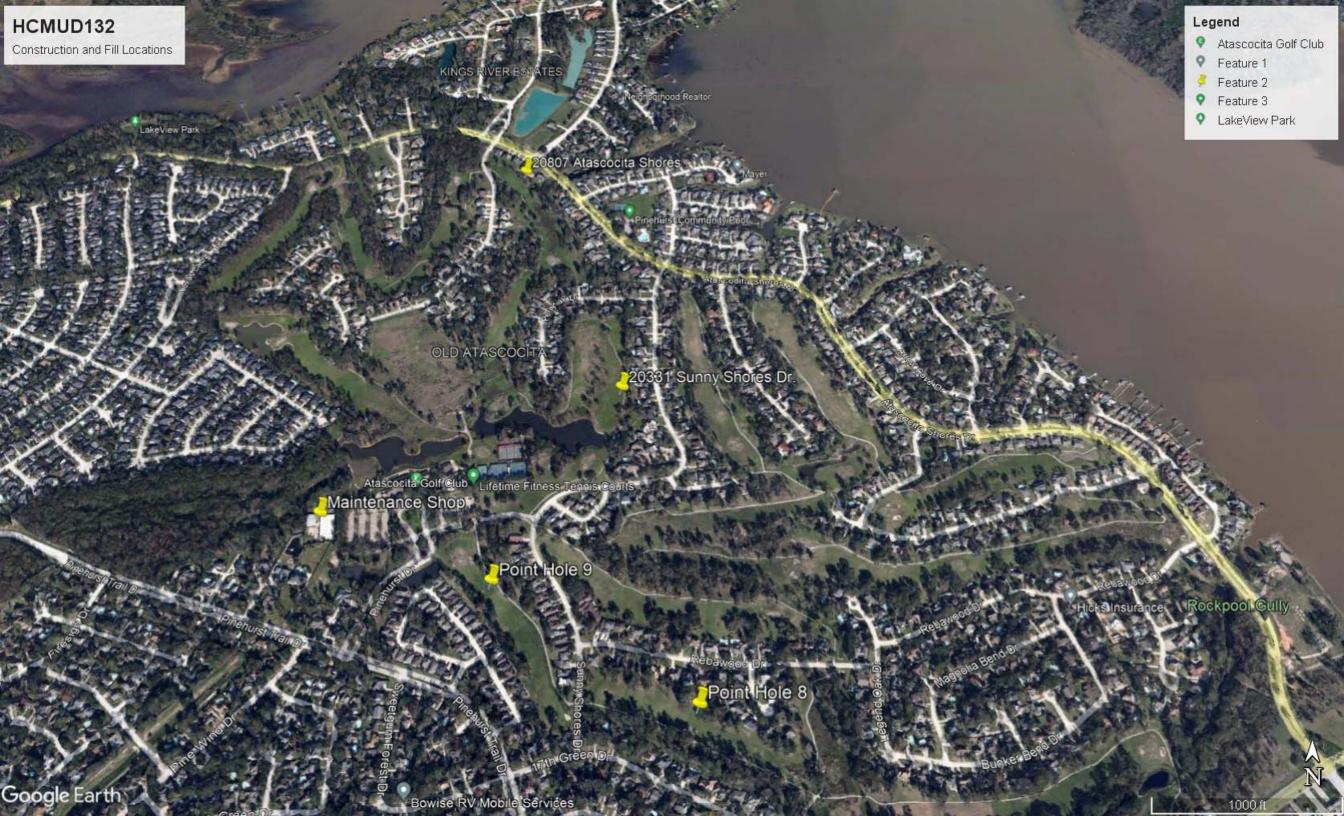
0 Calendar Days

166 Calendar Days

Recommended for Approval:

Gary L. Goessler, PE

Project Manager, Construction Management \* TBPE Registration No. F-1046



#### APPOINTMENT OF AGENT FOR THE 2022 DIRECTORS ELECTION

WHEREAS, Harris County Municipal Utility District No. 132 (the "District") is required to hold a Directors Election on the first Saturday in May of even numbered years for each open position unless the candidate for such position is unopposed; and

WHEREAS, pursuant to Section 31.123 of the Texas Election Code, if the Secretary of the Board of Directors does not maintain an office, the Secretary is required to appoint an agent (i) to maintain office hours, (ii) to maintain the documents, records, and other papers relating to the election, (iii) to receive any personally delivered document relating to the election that the Secretary of the Board of Directors is authorized or required to receive; and (iv) to make available for inspection and copying documents, records and other papers that are required to be maintained in the agent's office, subject to approval of the Board of Directors (the "Board"); and

WHEREAS, pursuant to Section 49.109 of the Texas Water Code, the Board may appoint a person, including a District officer, employee or consultant, to serve as the District's agent under Section 31.123, Texas Election Code;

# NOW, THEREFORE, BE IT KNOWN THAT:

- 1. The Secretary of the Board hereby appoints Jane Maher of Norton Rose Fulbright US LLP as the Secretary's agent to perform the duties provided by Section 31.123 of the Election Code and to perform any other ministerial duties in connection with the election that may lawfully be performed by such agent, and the Board approves such appointment.
- 2. The Board hereby appoints Jane Maher of Norton Rose Fulbright US LLP as the District's agent to perform the duties provided by Section 31.123 of the Election Code and to perform any other ministerial duties in connection with the election that may lawfully be performed by such agent.
- 3. The Secretary and the Board hereby confirm and ratify all actions previously taken by such agent in connection with the 2022 Directors Election.

**DATED** this 18th day of November, 2021.

Secretary Board of Directors	
Secretary, Board of Directors	
President Doord of Directors	
	Secretary, Board of Directors  President, Board of Directors

51195734.2 Exhibit G

# NOTICE OF DEADLINE TO FILE APPLICATIONS FOR PLACE ON THE BALLOT AVISO DE FECHA LÍMITE PARA PRESENTAR SOLICITUDES DE UN LUGAR EN LA BOLETA DE VOTACIÓN

# THÔNG BÁO VỀ HẠN CHÓT NỘP ĐƠN XIN GHI TÊN TRANH CỬ TRÊN LÁ PHIẾU 申請登記選票席位 截止公告

Notice is hereby given that applications for a place on the Harris County Municipal Utility District No. 132 Regular Election ballot may be filed during the following time:

Se notifica por el presente que las solicitudes de un lugar en la boleta de votación de la Elección Regular del Harris County Municipal Utility District No. 132 se pueden presentar durante el siguiente periodo:

Theo đây xin thông báo thời gian có thể nộp đơn xin ghi tên trên lá phiếu của Cuộc Bầu Cử Thường Lệ của Harris County Municipal Utility District No. 132 như sau:

特此公告,申請登記 Harris County Municipal Utility District No. 132 普通選舉之選票席位可在如下時間辦理:

# **Filing Dates and Times:**

Fechas y horarios de presentación de solicitudes:

Ngày và Giờ Nộp Đơn:

申請日期及時間:

Start Date: January 19, 2022 End Date: February 18, 2022 by 5:00 p.m.

Fecha de inicio: 19 de enero de 2022 Fecha de cierre: 18 de febrero de 2022 a las

Ngày Bắt Đầu: 19 tháng Một, 2022 5:00 p.m.

開始日期: 2022年1月19日 Ngày Kết Thúc: 18 tháng Hai, 2022 trước

5:00 chiều

結束日期:<u>2022年2月18日,下午5:00</u>

Office Hours: 9:00 a.m. to 5:00 p.m. Horario de atención: de 9:00 a.m. a 5:00 p.m.

Giò Làm Việc: 9 giờ sáng đến 5 giờ chiều 辦公時間:上午9:00至下午5:00

#### Physical address for filing applications in person for place on the ballot:

Dirección física para presentar solicitudes de un lugar en la boleta de votación en persona:

Địa chỉ đích thân tới nộp đơn xin ghi tên tranh cử trên lá phiếu:

親自辦理選票席位申請的地址是:

# HARRIS COUNTY MUNICIPAL UTILITY DISTRICT NO. 132

c/o Jane Maher at Norton Rose Fulbright US LLP 1301 McKinney, Suite 5100 Houston, TX 77010-3095

#### Address to mail applications for place on the ballot (if filing by mail):

Dirección para enviar por correo las solicitudes de un lugar en la boleta de votación (<u>si se realiza el trámite por correo</u>): Dia chi nhận đơn xin ghi tên trên lá phiếu qua thư (<u>nếu nộp qua đường bưu điện</u>):

辦理登記郵寄選票申請地址是(若以郵寄方式申請):

HARRIS COUNTY MUNICIPAL UTILITY DISTRICT NO. 132 c/o Jane Maher at Norton Rose Fulbright US LLP 1301 McKinney, Suite 5100 Houston, TX 77010-3095

Information to fax or email applications for place on the ballot (if filing by fax or email):

Información para enviar por fax o correo electrónico las solicitudes de un lugar en la boleta de votación (<u>si se realiza el trámite por fax o correo electrónico</u>):

Thông tin để gửi qua fax hoặc email các đơn xin đóng phiếu (nếu nộp bằng fax hoặc email):

傳真或通過電子郵件發送給選票的信息(如果通過傳真或電子郵件提交):

HARRIS COUNTY MUNICIPAL UTILITY DISTRICT NO. 132

c/o Jane Maher at Norton Rose Fulbright US LLP

FAX: +1 713 651 5246

Email: jane.maher@nortonrosefulbright.com

Printed Name of Filing Officer
Nombre en letra de molde del funcionario encargado
Tên Viết Bằng Chữ In của Viên Chức phụ trách Nộp
辦理申請官員印刷體姓名

Signature of Filing Officer Firma del funcionario encargado Chữ Ký của Viên Chức phụ trách Nộp Đơn 辦理申請官員簽名

Date Posted Fecha de colocación Ngày Niêm Yết 公告日期